





GEODIVERSITY IN UNESCO GLOBAL GEOPARKS







- Foreword Azores UGGp, Portugal - Europe Nine Islands - One Geopark: Where geodiversity becomes identity 5 Apuan Alps Uggp, Italy - Europe Geodiversity Sites in the Apuan Alps Geopark 6 Arxan UGGp, China - Asia Geodiversity in Arxan Geopark 7 Aso UGGp, Japan - Asia The Geodivesity concept strengthens disaster resilience in Koki Nagata, Aso Geopark Parco del Beigua, UGGp, Italy - Europe 8 Geodiversity meets biodiversity and culture in Beigua Geopark Bohemian Paradise UGGp, Czechia - Europe 9 The Unprecedented Geodiversity of the Bohemian Paradise Geopark 10 Burren and Cliffs of Moher UGGp, Ireland - Europe Geodiversity in the Burren and Cliffs of Moher Geopark 11 **Causses du Quercy UGGp, France - Europe** Geodiversity in Causses Geopark - a 250 million year old story 12 Chablais UGGp, France - Europe From Great Glaciations to the Building of Mountains, Travel Through Time in the Chablais UGGp 13 **Chelmos Vouraikos UGGp, Greece - Europe** The rocks, the mountains and the my Colca and Andagua volcanoes UGGp, Perú - S. America 14 Geodiversity highlights in Colca de Andagua Geopark 15 Cuilcagh Lakelands UGGp, Ireland / UK - Europe Cuilcagh Lakelands UNESCO Global Geopark: almost one billion years in the making 16 Djerdap UGGp, Serbia - Europe The Danube flows through the Iron Gate tn the Djerdap Geopark 17 El Hierro UGGp, Spain - Europe The Geodiversity of El Hierro Geopark English Riviera UGGp, UK - Europe From geological pioneers to UNESCO Global Geopark recognition Grevena - Kozani UGGp, Greece - Europe 18 19 Geodiversity in Geopark Grevena-Kozani 20 The Holy Cross Mountains UGGp, Poland - Europe From the Cambrian sea to the lowest mountains in the Holy Cross Mountains Geopark Hong Kong UGGp, China - Asia 21 Spectacular rhyolitic columnar rock formation of Hong Kong Geopark 22 Huanggang Dabieshan UGGp, China - Asia Magnificent Geosites within Huanggang Dabieshan Geopark 23 Karawanken-Karavanke UGGp, Austria & Slovenia - Europe eodiversity highlights in the crossborder Karawanken-Karavanke Geopark 24 Katla UGGp, Iceland - Europe Drumbabót Geosite 25 Kütralkura UGGp, Chile - S. America The geodiversity of the Kütralkura Geopark sustains touristic and educational activities about the ological evolution of Southern Andes Lauhanvuori - Hämeenkangas UGGp, Finland - Europe 26 A geodiversity hot spot in Lauhanvuori - Hämeenkangas Geopark 27 Lesvos Island UGGp, Greece - Europe eodiversity in Lesvos Island Geop Longhushan UGGp, China - Asia 28 Geography and Geodiversity of Longhushan Geopark Lushan UGGp, China - Asia 29 Geodiversity of Lushan Geopark 30 Maestrazgo UGGp, Spain - Europe ngular Geological Élements of the Maestrazgo Geopark Massif des Bauges UGGp, France - Europe 31 Geodiversity, the link that unites us 32 Mëllerdall UGGp, Luxembourg - Europe 33 Mudeungsan UGGp, Republic of Korea - Asia nic Activity and Sedimentation in Mudeungsan Geopark Ningde UGGp, China - Asia 34 Characteristics of typical geological heritage in Ningde Geopark Non nuoc Cao Bang UGGp, Viet Nam - Asia 35 odiversity in Non Nuoc Cao Bang Geopark Salpausselkä UGGp, Finland - Europe 36 A Landscape Created by Water in Salpa elkä Geopark Sanqingshan UGGp, China - Asia 37 The diversity of Granite landforms in Sangingshan Geopark 38 Seridó UGGp, Brazil - S. America The Seridó UGGp Geodiversity that frames the Brazilian 'sertão 39 Sobrarbe-Pirineos UGGp, Spain - Europe Geodiversity in a mountain environment in the Sobrarbe-Pirineos Geopark 40 Swabian Alb UGGp, Germany - Europe From Jurassic sediments to Karst phenomena, from volcanism to meteor impacts - the Geodiversity of the Swabian Alb Geopark 41 Taishan UGGp, China - Asia diversity in Taishan Geopark 42 **TERRA.vita UGGp, Germany - Europe** Coal swamp, dinosaur island, shark sea - the high diversity of palaeo-environments in the TERRA. vita Geopark Tianzhushan UGGp, China - Asia 43 Geodiversity in Tianzhushan Geopark 44 **Troodos UGGp, Cyprus - Europe** A unique geodiversity from a unique mountain in Troodos Geopark Yuntaishan UGGp, China - Asia 45 **Geological Characteristics of Yuntaishan Geopark** Zhangye UGGp, China - Asia Rainbow Mountains on the Silk Road 47 Kanbula Apiring Geopark, China - Asia Fantastic Kanbula Geopark 48 **UNESCO Global Geoparks**
- 2 GEOPARKS - NTERNATIONAL GEODIVERSITY DAY

What is a UNESCO Global Geopark?

List of UNESCO Global Geoparks

Global Geoparks Network



Geodiversity in UNESCO Global Geoparks

Published by: Global Geoparks Network

Executive editor: Nickolas Zouros

Publication Editor: Tony Ramsay

Editorial board: Tony Ramsay, Konstantina Bentana, Nickolas Zouros

Contributors:

Salomé Meneses, Eva Lima, Alessia Amorfini, Antonio Bartelletti, Giuseppe Ottria, Wang Lulin, Yang Liguo, Koki Nagata, Claudia Fiori, Giulia Castello , Blanka Nedvedicka, Eamon Doyle, Vincent Biot, Emeline Villeneuve, Philippe Andlauer, Sophie Justice, Iliopoulos George, Koumoutsou Eleni, Papadopoulou Penelope, Topouzidis Nikos, Roussinos George, Yammil Ramirez, Bilberto Zavala, Karin Taco, Kirstin Lemon, Martina O'Neill, Grainne O'Connor Dušan Mijović, Ramón Casillas Ruiz, Yurena Pérez Candelario, Cristina Ferro Fernández, Melanie Border, Malcolm Hart, Anna Mpatsi, Dina Gikas, Michał Poros, CHAN Yunam, NG Sin-pan, Li Feng, Darja Komar, Gerald Hartmann, Mojca Bedjanič, Suzana Fajmut-Štrucl, Jóhannes M. Jóhannesson, Berglind Sigmundsdóttir, Gabriela Tascón Fuenzalida, Sebastián Núñez Aillon, Manuel Enrique

Schilling Danyau, Patricia Herrera Pintor, Erika Alvarez Cortez, Pasi Talvitie, Konstantina Bentana, Nickolas Zouros, Ilias Valiakos, Fang Ren, HUANG Tao, Luis Mampel Laboira, Ángel Hernández Sesé, Christophe Lansigu, Birgit Kausch, Yeon Woo, Min HUH, Mao Lingyun, Ly, Doan Thi, Kati Komulainen, Tapio Kananoja, Jukka-Pekka Palmu, Marcos Antonio Leite do Nascimento, Matheus Lisboa Nobre da Silva, Marília Cristina Santos Souza Dias, Janaína Luciana de Medeiros, Silas Samuel dos Santos Costa, Ánchel Belmonte Ribas, Sandra Teuber, Iris Bohnacker, Bettina Claass-Rauner, Helge

Stark, Ding Haiyang, Tobias Fischer, Wen HUANG, Xiaoqing CHENG, Efthymios Tsiolakis, Vasilis Symeou, Wang Haonan, Rong Miao, Zhu Pengxian, Suonandajie

> Publication manager: Christos Paraskevaidis

Useful information related to UNESCO Global Geoparks can be found on the following websites: http://www.unesco.org/new/en/natural-sciences/ environment/earth-sciences/unesco-globaldeoparks http://www.globalgeoparksnetwork.org

www.visitgeoparks.org

Copyright: The publication and all the contributions and illustrations contained therein are protected by copyright. No part of this magazine may be copied or reproduced without the written approval of the publishers. This also includes commercial reproduction as an electronic data base and copying on cd rom. © 2022

6TH OCTOBER INTERNATIONAL GEODIVERSITY DAY

GEODIVERSITY **IN UNESCO GLOBAL GEOPARKS**

The Global Geoparks Network, in collaboration with the UNESCO Global Geoparks Secretariat, celebrates International Geodiversity Day 2022, All UNESCO Global Geoparks, their partners and stakeholders are asked to join the campaign to raise awareness of the value of Geoparks as unique territories with Geological Heritage Sites of international significance and as custodians of the

The 6th of October 2022 is the world's first celebration of the International Geodiversity Day. It is an annual global celebration which was approved on the 22nd of November 2021 by 193 Member States during the 41st UNESCO General Conference following a proposal from 109 international and national organizations, including the Global Geoparks Network (GGN).

Memory of the Earth!

UNESCO Global Geoparks are areas of high geodiversity. Rocks, fossils, minerals, landforms, soils, and the natural processes, that continually shape them, are components of their geodiversity. Geodiversity is the basis of biodiversity and for human cultures and their activities.

The Global Geoparks Network, in collaboration with the UNESCO Global Geoparks Secretariat, invites you to discover the uniqueness of the UNESCO Global Geoparks' geodiversity through the following activities coordinated by the Global Geoparks Network to celebrate the world's first International Geodiversity Day on the 6th of October 2022:

• Enjoy the following **video** which presents exceptional examples of the UNESCO Global Geoparks' rich geodiversity:

https://globalgeoparksnetwork.org/?page_id=2934

• Join the Global Geoparks Network **Facebook** page campaign and discover the five most impor-

• The Global Geoparks Networks social media campaign also promoted field activities organized by UNESCO Global Geoparks to celebrate the first International Geodiversity Day by providing schools, local inhabitants and visitors to engage with and understand the value of geodiversity in their territory.

• Connect to the following YouTube link and watch the **digital event** organized by the Global Geoparks Network in collaboration with the UNES-CO Global Geoparks Secretariat for the celebration of the International Geodiversity Day on the 6th of October 2022:

During this event the UNESCO and Global Geoparks Network Grant for Africa, the Arab States and for the Small Island Developing States was announced..

• Explore the geodiversity of UNESCO Global Geoparks in this GGN new publication "Geodiversity in UNESCO Global Geoparks" in which articles with photos of the various significant geosites in UNESCO Global Geoparks are presented.

Let's make the International Geodiversity Day a great moment for all Geoparks and their communities!

tant Geological Heritage Sites in each of the 177 UNESCO Global Geoparks from 46 countries:

https://www.facebook.com/globalgeoparksnetwork

The Global Geoparks Networks social media campaign includes a variety of promotional banners as well as posterss.

https://www.youtube.com/channel/UCUghhLY2we8YMUHoa6JGBbQ

3

Azores UGGp, Portugal - Europe Nine Islands - One Geopark: Where geodiversity becomes identity





Rocha dos Bordões (Flores island). (Photo by Eva Lima).

The Azores UNESCO Global Geopark's (UGGP) territory is composed of nine islands and several islets that emerged from the Atlantic Ocean's seabed, through the process of volcanic activity. This activity is strongly connected to the geodynamic context present in this region of the globe, and is affected by the existence of the Mid-Atlantic Ridge.

Despite the volcanic origin of the archipelago, all the islands present a unique and distinguished geodiversity. The different types of volcanic activity contribute to the variety of landscapes and volcanic products that result either from an acidic or basic composition, with eruptions ranging from explosive to effusive thus resulting in various volcanic forms and deposits.

The Azores UNESCO Global Geopark is an authentic mosaic of volcanic geodiversity, which allows us to tell the story of this territory, the story of Azoreans, a story that started around 6 million years ago, with the volcanic formation of these islands. The volcanic substrate, isolated in the middle of the Atlantic Ocean. became the stage for life, allowing the appearance of a unique biodiversity represented by native and endemic species. As a consequence of time, the inhospitable volcanic landscapes became inviting for humans, providing fertile soils, geothermal resources and magnificent landscapes. Despite several historical eruptions and earthquakes witnessed by Azoreans, this geological setting has become the essence of their identity and is represented in the traditions and religious practices existing



in all islands

The azorean geodiversity is part of Azoreans life and cannot be dissociated from the people. Unique coastal landscapes, calderas, small and large volcanoes, lagoons and waterfalls, emblematic prismatic joints, magnificent volcanic caves represented by lava tubes and volcanic pits with a unique fauna, lava fields flourishing with vineyards, the telluric heat in the form of fumaroles and hot springs, ruins of lighthouses, churches and houses that are testimonies to recent eruptions and earthquakes.

It is the role of the Azores UNESCO Global Geopark to preserve the identity of the archipelago through the promotion and conservation of its geosites. Protecting them through geoconservation activities, such as frequent monitoring and providing a cohesive educational programme that promotes the knowledge and the care for the azorean geodiversity. The promotion of this geodiversity is maintained by the Geopark and its partners, working towards the creation of a distinct geotouristic offer that allows visitors to discover all aspects of the azorean heritage, natural and cultural.

The geodiversity in the Azores is the first step for the understanding of Azorean identity, discovering it is discovering the Azores UNESCO Global Geopark, a mosaic of volcanic landscapes and traditions.

Salomé Meneses, salomemeneses@azoresgeopark.com

Eva Lima, evalima@azoresgeopark.com



Volcanic ridge (SJorge island). (Photo by Eva Lima)

Vila Franca do

Campo islet.

(Photo by Paulo

Pereira)

*P A R C O' Apuan Alps Uggp, Italy - Europe Geodiversity Sites A P U A N E in the Apuan Alps Geopark

he Apuan Alps (Tuscany, Italy)

preserve exceptional examples of geodi-

versity based on its world-famous marbles

and minerals, as well as on karst systems.

As a UNESCO Global Geopark, the Apuan

Alps UGGp works for promoting and dissemi-

nating the value of its geoheritage. Therefore,

alongside the geosites, several geodiversity

sites with educational, touristic and cultural

values have been identified. Here we present

three geodiversity sites that are among the

most beloved by tourists, as an example of

the Geopark's holistic approach celebrating

geoheritage together with cultural and natural

heritage to provide a narrative of its territory.

system with galleries more than 60 km long

developed along four different levels over a

depth of more than 1000 m, revealing iso-

static balance vs stages of uplift of the Apuan

The Corchia Cave is the largest Italian karst

traces of glaciations and tectonic structures.



The underground touristic trail inside the Corchia Cave, equipped with stainless steel bridges.

Alps. Its speleothems preserve the palaeoclimate archives of the Mediterranean area for the last million years. The relevance of the "The Giants" Corchia Cave, first explored in 1840, is also Potholes along related to its historical contribution to the Anguillaja progress of speleological exploration. Thanks



of gravity.

ble

At the beginning of the path, in connection with the riverbed of the Turrite Secca stream, a panel describes the scientific importance of this stream, which allowed the Italian geologist Antonio Stoppani to observe and understand the process of sub-riverbed water flow in 1872. Another panel explains the formation of these fluvial landforms, due to the abrasive action of rotating pebbles transported by the streams A third panel contains a poem that evokes a pothole that was destroyed to obtain a marble

ed and preserved. Alessia Amorfini, aamorfini@parcapuane.it Antonio Bartelletti, abartelletti@parcapuane.it Giuseppe Ottria, ottria@igg.cnr.it



Pico Mountain volcano (Pico island). (Photo by Paulo Henrique Silva Siaram)





to the creation of an underground trail along 1 km of natural galleries, the Corchia Cave is now the most visited tourist attraction in the Apuan Alps UGGp.

The Mt. Forato Arch is one of the largest Italian natural rock arches, forming the main watershed of the central-southern Apuan Alps. The arch resulted from the early development of two main fracture systems affecting marble and dolomitic marble; the intersection between these two fracture systems and their progressive widening led to the isolation of rock blocks that collapsed under the influence

Many legends and folk tales originated around this iconic mountain and its silhouette has inspired artists for centuries.

The interpretative panel of the Mt. Forato arch is located in Cardoso Village. From there, it is possible to admire the landscape and reach Mt. Forato by hiking on one of the most popular paths in the Apuan Alps.

The Giants' pot-holes of the Apuan Alps are mainly concentrated along two streams, Anguillaja and Fatonero, where dozens of large pot holes have been sculpted inside the mar-

block; the warning is that these outstanding elements of the geoheritage must be protect-

Mt. Forato Arch with its iconic "window" (32 m wide x 26 m high).

Arxan UGGp, China - Asia **Geodiversity in Arxan Geopark**



Aso UGGp, Japan - Asia مدن وموالمدلد التقارير المراجع The Geodivesity concept strengthens disaster resilience in Koki Nagata, Aso Geopark





Turtleback lava

Arxan UNESCO Global Geopark (Arxan UGGp) is located at the point where the eastern Tianshan-Xing'an fold zone amalgamates with the Daxing'anling giant uplift belt of the Cathaysian tectonic system. It is a topographic boundary zone in China and a crustal transition zone. Arxan UGGp has a remarkably rich geodiversity that includes diversified geology, volcanic landforms, natural springs, and assemblages of associated features and processes, which gave rise to the names "Hot Spring Holy Land" and "Volcano Kingdom".

Arxan UGGp includes a wide range of volcanic cones, lava flows, and volcanogenic lakes. Powerful, primarily alkaline basaltic eruptions left 46 volcanic structures and lava platforms on both sides of the Arxan River. Many lava landforms mentioned in volcanology literature or pictorials can be found well preserved in this area. In particular, the turtleback lava structure is the only large-scale, well-developed example in China. Moreover, in a 40 km² area of Shitanglin, hundreds of intact tumuli and fumarolic cones are evenly distributed.

Arxan UGGp has densely-distributed volcanogenic lakes, including six high crater lakes, one low crater lake (maar lake), one volcanic depression lake and six barrier lakes. Dichi, in particular, is a lake created by Hawaiian-type eruptions. This depressed flat-bottomed crater lake, created by collapsing lava, is the only one of its kind in China.

Strong Cenozoic orogenic activities created a series of fault zones in Arxan. Several stages of volcanic activity enriched the region with an extensive volcanic geoheritage and provided favourable tectonic conditions for natural springs. Groundwater flowing along the fault zones, mineralizing continuously during the process, until it emerged at the surface, forming the Arxan springs. The unique combination of volcanoes and natural springs in Arxan UGGp is fascinating and arouses great interest in discovering the natural wonders of the region

There are four groups of natural springs in

GEOPARKS - NTERNATIONAL GEODIVERSITY DAY

6

the Geopark: the Wuli Hot Springs, Arxan Sani- Dichi Volcanic tarium Springs, Jinjianggou Hot Springs and Yinjianggou Hot Springs. There are 76 springs in total, with temperatures ranging from 1°C to 48°C. The coexistence of cold and hot springs as little as 0.3 m apart is globally rare. The spring water is either weakly acidic or weakly alkaline, and contains health-enhancing minerals and elements. It is potable grade mineral water. Clinically, Arxan springs have therapeutic value for diseases of the locomotive organs and the digestive system.

Because geodiversity in Arxan UGGp has a range of values in many ways and it is threatened by human activities and urban development. Geoconservation is essential for the wellbeing of the present and future generations. Geodiversity and geoconservation deserve more attentions in Arxan UGGp.

Wang Lulin and Yang Liguo, lindakitten@gg.com

Arxan saniatarium springs

depression lake





Destroyed Kumamoto Earthquake

Districts in Nishihara Village.

Aso UGGp experienced a series of magnitude 6 and magnitude 7 earthquakes in 2016. It was the first time in Japan's recorded history that an intensity of 7 was recorded in a series of seismic activity. The Kumamoto earthquake caused significant damage, with 273 people killed and approximately 200,000 people forced to live in evacuation centres throughout Kumamoto Prefecture. Based on excavating trenches Toda et al (2019) point out the activity on the Futagawa fault that caused this earthquake may have occurred about once every 2,000 years.(Fig.3) Today, the infrastructure has been almost restored, but the impact of the earthquake remains strong in the memory of the residents and the local culture.

Anxiety immediately after the quake

Immediately after the earthquake, many residents commented, "I wondered why this happened," and "I thought there would never be a major earthquake in in Aso". They spent their time in the elementary school where they were evacuated, frightened by aftershocks without any information about the current situation.

On the other hand. Natsuko Kodama, a Geopark staff member at the time, said "I felt this earthquake is the movement of the Earth.



13-25.

Therefore, Aso Geopark will continue to work on disaster mitigation using the concept of geodiversity, and create a society where there is never again the confusion and anxiety of "I can't believe this happened". Koki Nagata, koki@aso-geopark.jp



I had never learned about Earth science, but I naturally accepted the geological characteristics and geological processes of Aso caldera through my involvement in the Geopark programme". She said that even immediately after the earthquake, she did not panic in terms of "why did something so terrible happen? so, I I was easily able to switch my mind to recovery and how I should respond to this disaster. "

Geodiversity and Disaster Mitigation

This Aso UGGp staff's experience suggests that the Geopark programme and the concept of geodiversity may be able to reduce anxiety in the immediate aftermath of an earthquake. Geodiversity is a dynamic concept that not only describes the elements in of Non-Living Nature, but also encompasses its processes, and helps us understand Earth phenomena that are unlikely to be encountered in one's lifetime, such as the Kumamoto earthquake.

Reference: Toda, S., Torii, M., Okuno, M., Konno, A., Ono, H. and Takahashi, N. (2019) Evidence for Holocene paleoseismic events on the 2016 Kumamoto earthquake rupture zone within the Aso ccaldera: A trench excavation survey at Kurokawa, the town of Minami-Aso, southwest Japan. Active Fault Research, No.51, Futagawa fault. The vegetation attached to the rock decreases toward the left of the photo, indicating that the fault has moved repeatedly.

Parco del Beigua, UGGp, Italy - Europe **Geodiversity meets** biodiversity and culture in Beigua Geopark



Český ráj Bohemian Paradise UGGp, Czechia - Europe **The Unprecedented Geodiversity** of the Bohemian Paradise Geopark



The Block fields. (Photo by Roberto

Guaschino)

▲ Geopark with its feet in the sea. The 12 km Aflat walk that connects Varazze to Arenzano, can be explored on foot or by bicycle all year round, was once a railway track overlooking the sea. Here 250 million years ago there was an oceanic seabed, consisting of ophiolites, metagabbro and serpentinites, which the locals simply call gianchi (whites) and neigri (blacks).

A Geopark with its heart in the mountains. Walking along the Alta Via dei Monti Liguri, a trail with a spectacular terrace overlooking the sea, you can reach the blockfield, a vast accumulation of rocky blocks, evidence of ancient geomorphological processes. The Faiallo Pass, a stopping point along the Alta Via, is a perfect place to start a hike towards the wild Cerusa Valley, through rock pinnacles and hidden lakes. The mountains that line the the coast are well-known areas where birdwatchers can observe migrating birds heading for their nesting places.

The Panorama point in Beigua Geopark.

A Geopark with an ancient history. Twenty-(Photo by Roberto eight million years ago or more the local envi-

ronment was very different from today. There was lush vegetation, typical of a rainforest with tree ferns, palms, magnolias and a vast sea with colourful fish, sharks and dugongs swimming in the shallows. Discover the exhibition at the Park Visitor Centre in Sassello where the small museum displays the geological evolution of the Beigua area in the Oligocene Epoch. Find the traces left in the landscape by the fossil coral reef of Maddalena in Sassello or the fossilised fern imprints at Stella Santa Giustina.

On the outskirts of the village of Sassello the Deiva Forest is crossed by a network of paths to explore either on foot, by mountain bike or on horseback, and in winter with snowshoes. It is a perfect place to admire the autumn leaf colour. Heading towards Monte Beigua you can find the Laione peat bog, a precious wetland which hosts the habitat for insectivorous plants such as Drosera rotundifolia.

A Geopark of contrasts. In the quiet landscape of the Tiglieto Plain lies the 900 years old Cistercian Abbey, which preserves within its walls the stories of the medieval period. Not far away you can find the wild scenery of Val Gargassa in Rossiglione where, between rough conglomerate walls, the rushing torrent has carved a deep canyon, with rugged rock forms reflected in little lakes.

In the nearby village of Campo Ligure a castle dominates the tangle of narrow alleyways and streets overlooked by many workshops producing filigree, the precious arabesques of thin threads of gold and silver.

Not to be missed, a geological treasure hidden in the Masone Valley the Snake Waterfall situated between dark green rocks, serpentinites and serpentinite schists.

Claudia Fiori, Giulia Castello, turismo@parcobeigua.it

Beigua Geopark. (Photo by Marco

Winter time in





Hruboskalsko Sandstone Rock Town.

> he UNESCO Bohemian Paradise Geopark possesses a wide range of geological and geomorphological phenomena as well as locations with significant palaeontological, archaeological and mineralogical attributes. The Geopark is situated in an area where three different geological features meet: the Bohemian Cretaceous Basin, Železný Brod Crystalline Complex and the Krkonoše Piedmont Basin creating the remarkable diversity of the Geopark's outstanding geology and wildlife. The landscape has a rich cultural and natural heritage and is an excellent example of the influence and importance of both the natural environment and natural resources for the economic and cultural development of the local inhabitants.

Over hundreds of millions of years, the area

of the Geopark was repeatedly flooded by seas and was situated at the bottom of lakes. It was also a volcanically active on several occasions. As a result of these processes a landscape full of wild rocks, volcanoes, karst phenomena, rivers, romantic valleys, forests, meadows and lakes evolved.

Hruboskalské Rock Town

The most extensive rock city in the Bohemian Paradise, formed by quartz block sandstones, includes hundreds of rock massifs and individual towers that reach a height of up to 60 m. The foundations of the rock city were created in the younger Pleistocene, while the honeycombs, rock ledges, cavities and windows were created during the Holocene.

Troskv

The most famous symbol of the Bohemian Paradise. The erosional remains of a cinder cone of a volcano that was active 16.5 million years ago. Erosion has exposed the volcano's double feeding channel formed by basanite. On both peaks and between the volcanic cones lie the remains of a castle from the 14th century.

Kozákov (744 m.)

This hill is a geologically and mineralogically significant location with many outcrops



Trosky Volcanic Cones.



on the slopes. Permian, Cretaceous and Neogene rocks contribute to its geology. The most common rocks consist of Permian andesitoids (melaphyres). Today, these are exposed mainly on the southern slope of Kozákov. In the veins and amigdales there are gem varieties of guartz (agate, jasper, chalcedony, amethyst, kasholong opal etc.). Other minerals include zeolites and calcite minerals. On the western slope, the Permian andesitoids are overlain by siliceous sandstones of the Peruc and Korvcan with remains of plants and bivalve impressions. These rocks form a tectonically uplifted block. Palaeozoic dolomites are associated with remarkable pseudokarst features and archaeologically important caves. The top part of Kozákov and part of its eastern and northern slopes are made up of Neogene basalt Kozákov as a mineralogical locality was already known to artists in the early Middle Ages, when local jasper was mainly used. Ornaments and reliefs made from it can be found on artefacts in collections across Europe.

Agate.

Blanka Nedvedicka, info@geoparkceskyraj.cz

9

Burren and Cliffs of Moher UGGp, **Ireland - Europe**

Geodiversity in the Burren and Cliffs of Moher Geopark



Burren National Park

> The Burren and Cliffs of Moher UNESCO Global Geopark (UGGp) is located in County Clare on the west coast of Ireland and is famous for its landscape formed on Carboniferous sedimentary rocks. The main area of the Geopark is dominated by large areas of exposed Lower Carboniferous (Mississippian) limestone and the extensive karst features developed on and below the limestone surface. Overlying the limestone is a thick sequence of Upper Carboniferous (Pennsylvanian) sandstones, siltstones and shales, most dramatically exposed along the world-famous Cliffs of Moher.



Doolin Cave

The area of exposed limestone is known as the Burren (meaning 'rocky place' in Irish), an area of gentle hills and valleys that have been inhabited by farmers for 6,000 years. The limestone was formed in a shallow tropical sea close to the equator 330 million years ago and is packed with fossils, including brachiopods, corals, crinoids and many microfossils. The limestones are very pure, but shale layers are present in some sections which represent soil horizons that developed during periods of exposure when sea-level fluctuated during the Car-



Cliffs of Moher geosite.

boniferous glacial period. These shale layers contribute to the formation of limestone terraces which formed by glacial plucking when the area was covered by thick ice sheets during the last glacial maximum, 21,000 years ago. One of the best places to see this is the Burren National Park Geosite.

Our most iconic Geosite is the Cliffs of Moher, a coastal cliff section that extends for 9km between Doolin and Hags Head. This sheer cliff section exposes gently dipping beds of sandstone, siltstone and shale which can be viewed along a coastal path all year round or from

below by boat during the tourist season. The sediments of the Cliffs of Moher were originally deposited by large rivers depositing sediment offshore that formed a series of deltas. This mixing of fresh and marine water is reflected in the fossils which include a mixture of terrestrial plant material and marine organisms such as goniatites. In addition, local family-owned guarries extract Moher Flagstones which contain impressive trace fossils.

The surface and subsurface of the Burren limestone has been extensively affected by water, which dissolves limestone. This has produced a karst environment and the effect of water varies from producing small surface pits and hollows to extensive cave systems with welldeveloped stalactites. The presence of welldeveloped joints in the limestone has led to the development of clints and grikes and limestone pavement. Doolin Cave Geosite is a family-run show cave experience which has one of the longest (7m) free-hanging stalactites in Europe.

Dr. Eamon Doyle, edoyle@clarecoco.ie



Causses du Quercy UGGp, France - Europe Geodiversity in Causses Geopark - a 250 million year old story



Phosphatière, phosphate cave. of Pech Crabit.

> (Photo by Martin Taburet)

Mill and waterfall of the Moulin du Saut. (Photo by

Emeline Villeneuve

The formation of the Causses du Quercy began 250 million years ago when the Quercy was submerged under water. The accumulation of sediments led to the formation of the limestones that form the Geopark's plateau. The geological history of the Causses du Quercy contains evidence of a succession of landscapes: rocky tropical forest, tropical savannah, glacial periods to present day landscapes and finally the present day landscapes of limestone plateau and valleys. Humans arrived on the Causses du Quercy about 350,000 years ago. From prehistoric times to the present day, through the Middle Ages and the 19th century, man's passage is written here in stone. A rich heritage of stone monuments and constructions bears witness to this human occupation

The crowning glory of the Geopark, the phosphate caves provide a window into the evolution of the climate during very specific periods of the geological time scale. «Phosphate holes», exploited for a short period at the end of the 19th century. contained the fossilized bones of mammals, reptiles and birds, seeds, flowers, insects, myriapods etc. From these precious fossils, palaeontologists can recreate the disappeared world of a tropical



Quercy, with both forest and savannah which was Resurgence of inhabited by various intriguing animals and plants. Saint Sauveur. These natural cavities, once exploited by man, have revealed, through the 700 or so species of fossils Martin Taburet discovered, a specificity that is almost unique in the world. The expression of some 30 million years of the continuous evolution of species and climate in the Causses du Quercy ! There is very little surface water on the causse. Streams on the impermeable soil infiltrate the

limestone when they reach the causse. They continue their journey below ground where after travelling through the depths of the karst landscape, the subterranean streams resurface forming pools of clear water. These fascinating deep pools are known as emergences. These are much favoured by cave divers who explore the flooded underground galleries.

Because water is rare on the surface of the causse people have always sought to retain and exploit it. The «Lacs de Saint Namphaise» were excavated in the limestone of the causse to gather rainwater. They were used as drinking-places for the flocks and herds but nowadays are rarely used and are replaced by more practical portable tanks. However, they provide a habitat for a whole range of small creatures that favour damp environments and contribute to the biological diversity of the causses including salamanders, newts, dragonflies etc. Whenever water flows intermittently or permanently on the surface, mills transform the flow of water into a mechanical force, as at the Moulin du Saut mill, built on the Alzou River in the 18th century.

The Causses du Quercy UNESCO Global Geopark aims to give everyone the opportunity to travel through time and to discover it's geological eras, civilisations and rich biodiversity.

Vincent Biot, vbiot@parc-causses-du-quercy.org Emeline Villeneuve. evilleneuve@parc-causses-du-guercy.org Philippe Andlauer, pandlauer@parc-causses-du-quercy.org



(Photo by

Chablais UGGp, France - Europe From Great Glaciations to the Building of Mountains, Travel Through Time in the Chablais UGGp



Chelmos Vouraikos UGGp, Greece - Europe CHELMOS VOURAIKOS UNESCO GLOBAL GEOPARK The rocks, the mountains and the myths...



helmos Vouraikos is located in the North Peloponnesus, Greece and occupies an area of 647 km². Its inhabitants, with no more than 27,000 people, live in small towns and villages in between high mountain peaks and deep river gorges!

The Geopark area has a rich geoheritage represented by various rock types that formed an extraordinary during eight different geologic periods and describe the story of the Earth's development through time, especially the internal and external processes that have shaped the Earth. Within the territory of the Geopark 40 geosites have been designated to-date. All of them are publicly interpreted and used for geotourism. Nineteen of them have been acknowledged to be of scientific importance and 12 are used for educational purposes. Additionally, nine are of internationally recognized value (SCI and SPA areas). In the Geopark's territory there are also several sites of archaeological, natural and cultural interest which are included in the Geopark's catalogue of sites of interest.

when the area was covered by the sea, where sedimentary rocks were formed (mostly limestones). With the passing of time, tectonic compression resulted in uplift. Chelmos Mountain emerged, revealing a wide variety of geomorphological features (caves, poljes, sinkholes, moraines, cirques, alpine lakes, steep slopes and waterfalls) which tell the story of community. the Earth.



The story begins 485 million years ago,



Photo from the

touristic part of

the cave. It is

stalagmites.

curtains and

landform.

The Feneos

drainage is

captured by

sinkholes

suffusion

three solution

created through

processes. The

sinkholes are

a few metres

wide and are

connected with

ancient Greek

This pinpoints

their diachronic

importance for

the landscape

and their

connection

to the local

mythology.

polie surface

decorated with

gours that form

slate mining tradition continues to this day. A platy limestone (not a true slate) is worked using methods passed from father to son over generations. (© SIAC, S Justice).

influenced by the Wurm glaciation (60 000 - 12 000 years ago). A great stretch of golden sand marks the popular tourist beach of Excenevex, the only natural sandy beach on the 200km shoreline of Lake Geneva. Rare continental hydraulic-aeolian dune processes are driven by a prevailing wind (the Bise), which remobilises glacial deposits in the lake. Variations in the lake level expose subaguatic dunes, that then migrate onshore. An area of hydraulic and fossil dunes is protected as an important Natura 2000 Habitat site.

Internationally renowned for its mineral water, the Evian spa town has been bestowed with a great natural gift: an extraordinary layered glacial sedimentary sequence over 400m thick. Sealed by thick impermeable clavs at its upper and lower surfaces that maintain its guality, water slowly permeates through the unit where it is filtered and mineralised. Since 1992 local municipalities, the evian® company and local stakeholders have worked together to preserve the water resources

Landscapes continue to evolve, sometimes in an abrupt manner. On the night of 11th March 1943, a landslip caused by heavy rain and unstable bedrock cause a huge mudslide that damned the River Brevon, forming Lake Vallon. This natural disaster forced numerous families to hurriedly pack their belongings, dismantle their wooden houses and relocate their businesses. Dramatic black and white footage of the incident was the main story on the national news in wartime France. Traces remain in the landscape to this day that include the submerged foundations of farm buildings.

Sophie Justice

he exceptional geodiversity of the Chablais

UGGp is archived in 85 contrasting geosites.

These chapters of Earth history recount the forma-

tion of the Alps and the last great glaciation and

are intimately linked to its exceptional local flora

Today's peaceful mountain summits of the

preserved pillow lavas and rocks known as hyalo-

clastites (angular fragments of volcanic glass). The

oceanic ensemble at the Tete du Vuargne is dated

In the Ardoisières Valley, Morzine, an important

Most of this unit, however, bears the scars of the

supercontinent Pangea being ripped apart, around

190 million years ago. Sporadic earthquakes ac-

companied the formation of the rift and caused its

underwater cliffs to collapse. Clearly visible to the

The economic activity of the Chablais is strongly

The well-formed nillows in nillow lavas range in length from 50cm to 180cm in the Chablais UGGp. Part of and fauna, and rich human story. an ophiolitic southern Chablais UGGp belie their restless past. unit dating back to the Jurassic, Under the slopes of one of the world's largest ski these rocks are areas lie rare alpine ophiolites1 that include well rarely preserved in the geological record. Today they are found at more than 168 million years old and tells of the at an elevation of 2000m - subduction of an ancient ocean and subsequent despite the fact formation of the Alps. that they were formed in the slate mining tradition continues to this day. A platy depths of an limestone (not a true slate) is worked using methancient ocean. ods passed from father to son over generations. (© F Tognetto).

Lake Vallon. naked eye, this jumbled, angular debris is today fro-Bellevaux is a zen into distinctive new units, the Lower and Upper new feature in Breccia the landscape formed by a large, slowmoving mudflow that damned the River Brevon. Today the foundations of destroyed buildings and drowned trees are exposed in the lake. (© SIAC. – A Berger)



12 GEOPARKS - NTERNATIONAL GEODIVERSITY DAY



The famous geosite Cave of the Lakes, developed along a NW-SE oriented fault line. from the rich and impressive speleothems found in part of the cave, the most impressive feature is the presence of 13 successive and terraced underground lakes located at different levels, that were formed due to the slow flow and stagnation of water, resulting in the formation of calcite walls (gours or rimstones) which are still growing. Excavations that occurred in the first section of the cave found rich archaeological and palaeoanthropological remains of Neolithic age showing that the cave was inhabited since 5650 BC.

Mt Chelmos is another part of the Geopark with significant geodiversity that also displays several landforms characteristic of extensive past glaciation. At least three Middle to Late Pleistocene glacial phases can be identified from the different landforms, distributed radially around the highest peaks (Psili Corfi and Neraidorachi geosites) and tell the story of when the Earth was much cooler.

While uplift created mountains, erosion reduced them! In this way the spectacular Vouraikos Gorge was formed It combines ideally the wild beauty of the landscape, the rich geodiversity and the unique biodiversity. The historic Odontotos rack railway "climbs" the gorge, offering the visitor a different perspective of the natural heritage of the area.

The intense geomorphology excited the imagination of our ancestors who left us a great mythological legacy! Hercules was wondering around the area "digging" sinkholes in Feneos polje and "cutting" gorges (geosite Portes-Triklia-Vouraikos gorge) and Achilles became immortal in the waters of Styx waterfall, except for his heel of course !

lliopoulos George, iliopoulosg@upatras.gr Koumoutsou Eleni, koumoutsou_e@yahoo.gr Papadopoulou Penelope, penelpapadop@upatras.gr Topouzidis Nikos, n.topouzidis@necca.gov.gr Roussinos George, roussinos@yahoo.gr

Vouraikos Gorge at Geosite Portes-Triklia, which according to mythology Hercules himself was responsible for its creation. The famous Odontotos rack railway crosses the steep slopes of the limestone in the gorge which have been uplifted by tectonic movements and sculptured by river erosion.

Colca and Andagua volcanoes UGGp, Perú - S. America **Geodiversity highlights** in Colca de Andagua Geopark



the Amazon

Cuilcagh Lakelands UGGp, Ireland / UK -CUILCAGH LAKELANDS GEOPABY Europe

Cuilcagh Lakelands UNESCO Global Geopark: almost one billion years in the making



he Cuilcagh Lakelands UGGp has nearly 900 million years of geological history and charts the journey of the island of Ireland, from its location as a divided landmass on two separate continents in the southern hemisphere, to its present absolute location at approximately 54°N. The varied landscapes of the Cuilcagh Lakelands UGGp are an expression of the area's diverse geological history in an unspoilt corner of the Irish countryside, with the most significant geological highlights presented below.

The area is dominated by its Carboniferous geology, consisting of sedimentary rocks of late Visean to early Namurian age deposited in a wide range of marine, supratidal and deltaic environments. The horizontal stratigraphy underlies the upland areas of Cuilcagh Lakelands UGGp, now dissected by glacially-carved valleys leaving behind plateau-topped mountains and hills. The highest point of these is Cuilcagh Mountain at 665m, with a near complete sequence of the Carboniferous Leitrim Group spanning over 8 million years. This is one of very few exposures of this age that display such a wide variety of lithologies and fossil assemblages. The numerous exposures provide outstanding examples on which to base the principles of, and on which to demonstrate the interaction between litho- and biostratigraphy.

Cuilcagh Lakelands UGGp is best known for its Carboniferous limestone. Its presence has led to the development of an extensive upland karst with glacially modified karst, pre- and postglacial karst, surface and underground karstification, and com-



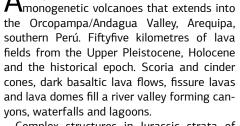
opportunities for studying a

great variety of depositional settings including marine, supratidal and deltaic environments.

Landslides in Colca Valley. The thaw of ice and snow on the North Slope

Volcanoes in

Andagua Valley.



∧ ndagua Volcanoes Valley. A Group of

Complex structures in Jurassic strata of Sucna Hill. Complex chevron folds and faults in Jurassic grey sandstone and black shale strata of the Puente Formation, near the mouth of the Mamacocha River in the Colca River Canyon, a didactic example of the multiple tectonic phases of the Andean orogeny.

Mismi Mountain, sacred mountain and source and headwaters of the Amazon River. A volcanic structure formed during the Mio-Pliocene (12-3 million years ago), where the Mismi snowy mountain (5,597 m above sea level) stands out as part of the Chila mountain range, and creates a drainage divide.

created the Apacheta ravine, part of a net-Mismi Mountain origin and work that contributes to the Amazon River, headwaters of flowing towards the Atlantic Ocean traveling 7,100 km and making it the longest river on River. the planet. The snow melt also allows the development of agriculture on the right bank of the Colca, a sacred mountain revered by the Collagua culture to this day.

Landslides in Colca Valley on palaeolake deposits from 600 thousand years ago. Lacustrine sediments of the Colca Formation, deposited in a "palaeolake", formed due to the closure caused by the collapse of the northern flank of the Hualca Hualca volcano approximately 600 thousand years ago. Populations on both margins of the valley created pre-Hispanic agricultural platforms and roads and settled on these deposits. Madrigal, Lari, Maca, Achoma, Ichupampa and Yangue, are affected by landslides, such as the landslide that recently occurred in the year 2020 in Achoma that affected platforms and the tourist infrastructure.

Colca Canyon. The canyon section of the Colca River in the Central Andes, south of the Nasca ridge, southern Perú is 100 km in length, has a difference in altitude of 1,800 m and mountain ecosystems between altitudes of 2,950 m and 1,150 m. It cuts through Proterozoic metamorphic basement rocks. Upper Jurassic-Cretaceous sedimentary sequences, fossiliferous deposits and Palaeogene-Neogene volcanic and intrusive rocks. This is a geologically active zone with folds and faults associated with Andean Tectonics, strato volcanoes, lava fields and Plio-quaternary monogenetic cones formed during the last two million years., active neotectonic faults, hot springs and impressive landscapes.

Yammil Ramirez, yammil.ramirez@gmail.com Bilberto Zavala, bzavala@ingemmet.gob.pe Karin Taco, nirak_rth@gmail.com

Oughter: The geomorphology of Lough Oughter is located within an area of ribbed moraines that contains some of the largest ribbed moraines in the world.

Lough

ous Province.



plex hydrological catchments. The Marble Arch cave system and the associated karst in its catchment are widely regarded as one of the finest examples of a mature karst landscape in the UK and Ireland with a catchment of approximately 27km², and over 10km of explored passageways.

Although rarely seen at the surface, Palaeogene dykes have had a profound impact on the hydrology of the area and are an important part of the geological heritage associated with the opening of the North Atlantic in the early Palaeogene Period. One of these dykes, the Cuilcagh Dyke, is unique in Ireland in having both normal and reverse magnetic polarity anomalies. The Kingscourt-Donegal dyke swarm and the smaller Erne dyke swarm form part of the much larger North Atlantic Palaeogene Igne-

The bedrock that makes up the Cuilcagh Lakelands UGGp was sculpted and moulded during the Quaternary Period by repeated glaciations. These are responsible for both erosive and depositional glacial landforms including u-shaped valleys, drumlins and glacial erratics. Some of the most important glacial features, however, are seen at Lough Oughter set within a field of ribbed moraines. The entire field includes over 3,000 glacial features, but this subset covers an area of 180Km², containing approximately 160 individual features, and includes some of the largest individual ribbed moraines found anywhere in the world

Kirstin Lemon, klem@bgs.ac.uk Martina O'Neill, martina.oneill@fermanagh.com, Grainne O'Connor. g.oconnor@cavancoco.ie



Marlbank: The Marlbank consists predominantly of limestone hills with a limestone escarpment. The topography is especially notable, reflecting the Carboniferous sea floor on which the limestone formed, with the hills representing 340 million year old mud mounds

Djerdap UGGp, Serbia - Europe The Danube flows through the Iron Gate tn the Djerdap Geopark



Cave Gradašnica

- It stands

out for the

depth of light

penetration

(almost 125

m) and, the

accumulation

of amorphous

silica - the first

from the

entrance


El Hierro UGGp, Spain - Europe **The Geodiversity of El Hierro** Geopark

amphitheaters at the junction between each two of these three ridges gives rise to the characteristic three-sided pyramid shape of the Island of El Hierro.

One of the most interesting structures is the San Andreas Fault. This fault, and other related faults, with polished, smooth and striated surfaces, are the geological vestige of an event that occurred hundreds of thousands of years ago, when the southeastern flank of the island began to slide without becoming completely detached. The mark of this drastic process is recorded in the morphology of the land. In the escarpments produced by these landslides and in the sea cliffs, we can observe

volcanoes.


tres



 $\mathbf{O}^{\text{ver 1.2}}$ million years ago, the Island of El Hierro emerged from the ocean after a **basaltic** long history of submarine growth on the surface of the oceanic crust of the African plate. There have been five volcanic edifices in its history: Tiñor. El Golfo-Las Plavas and the three ridges or rifts.

The instability of the El Golfo-Las Playas volcanic edifice and the rifts, due mainly to its excessive growth and the accumulation of volcanic material, initiated gravitational mega-landslides that produced large deposits of rocky avalanches on the ocean floor. As a result, the island has three impressive amphitheater like escarpments which are open to the ocean. Examples can be seen in the majestic valley of El Golfo, in the Las Plavas arch or in the Julan arch, partially filled by strongly inclined sediments, pyroclasts and lava flows due to subsequent volcanic activity that sometimes formed volcanoes such as Tanganasoga. The presence of these three





Beach Cliffs.A pyroclastic cone with its feeding dike sectioned by the cliff.

El Golfo Vallev. An amphitheater formed by a mega-landslide.





discoverv in Serbia ite and granodiorite, which has been exploited for almost a century. In the area of Left River, there are outcrops of black phyllites of Carboniferous age, which are of scientific importance for the study of the Palaeozoic complex of the southern Carpathians. The Palaeozoic complex terminates in Permian red sandstones that extend as a narrow zone along Poreč Bay and upstream, along the left bank of the Poreč River. The Permian red sandstones are overlain by Liassic limestones with alternating flaggy and cherty limestones and marls with an abundance of ammonites.

Within the Djerdap Geopark, the geomorphology is varied and characterized by features created by fluvial and karst denudation. Djerdap consists of four gorges: Golubac Gorge, Gospodjin Vir with Boljetinska River Canyon, the most attractive geoheritage site, and Kazan and Sip Gorges. Geomorphological sites of particular interest are Veliki Štrbac, Mali Kazan and Veliki Kazan where the Danube is at its narrowest (150 m) and deepest (about 90 m).

Dušan Mijović, dusan.mijovic@npdjerdap.rs

Kladušnica terrace river terrace sediments, one of the incision phases of the Danube River

rim.

The geodiversity of the Djerdap Geopark area is very diverse and apart from geological sites, there are also morphological features, dominated by the Djerdap gorge, the longest elbow in Europe. The Djerdap gorge stretches from the Fortress "Golubački grad" downstream in the Southern of the Danube to Kladovo, over a distance of Carpathians' of 117 km. Morphologic features of Djerdap indicate that the Danube formed the gorge during a long period of continuous erosion and downcutting into the mountain massif of the Carpathians. Along the gorge, the remains of a succession of river terraces mark nine stages in the downcutting process. The youngest river terrace is located near Kladušnica and is a geoheritage site.

> Tectonic events in the region, which is part of the Carpathian arc, are reflected in the recent structural pattern and numerous longitudinal structural zones. Two ranges of nappes, named Gheticum and Krainicum, are the outstanding tectonic structures. The Homolje crystalline massif. Poreč and Miroč units are three minor structures.

> The oldest rocks are found in the crystalline massif of Homolje which is composed of two Proterozoic rock complexes. The lower complex consists of plagioclase gneisses tectonically and erosionally covered by different schists. The Miroč unit also contains chloritic/sericitic and actinolitic schists, and Precambrian to Ordovician gabbros. These are transgressively overlain by Silurian/Devonian sandstones, argillaceous schists and limestones exceeding 250 metres in thickness and Lower Carboniferous limestones and conglomerates including porphyries and rhyolite. Near Brnjica, the Palaeo-

numerous cross-sections through pyroclastic cones. These are split in half, with their feeding dike exposed, which allows us to see at a glance the internal structure of these small

But, one of the most extraordinary features that the El Hierro Geopark treasures are its spectacular lava fields. Some are formed by thin sheets of lava, with smooth surfaces or with deep wrinkles and folds. Here the flowing lava produced incredible organic forms of ropes, strings or guts, which are rightly nicknamed "corded lavas" or "guts".

These very fluid lavas, extruded from fissures and "hornitos"at high temperatures, could travel over distances of several kilome-

In these landscapes of unusual beauty, we can also find channels through which we now imagine the flow of lava or remains of volcanic tubes, some of which are well preserved and accessible to visitors.

Ramón Casillas Ruiz, rcasilla@ull.edu.es Yurena Pérez Candelario, yperez@elhierro.es Cristina Ferro Fernández, crisferrfer@gmail.com

El Lajial. Pahoehoe lava field



English Riviera UGGp, UK - Europe From geological pioneers to UNESCO Global Geopark recognition



GLOBAL GEOPA



Grevena - Kozani UGGp, Greece - Europe Geodiversity in Geopark Grevena-Kozani



Folding at Orestone off Hopes Nose.

nique in Western Europe, the English Riviera UNESCO Global Geopark (ERUGGp) is geologically renowned for its marine Devonian limestones, which are of great historical importance. The rich faunas yielded by these rocks were used, in part, to characterise the original Devonian System of the pioneering geologists Adam Sedgwick and Roderick Murchison. Later, deformed during the Variscan Orogeny, the limestones today form a dramatic and intricate coastline with the two headlands of Berry Head and Hopes Nose creating the sheltered environment of Tor Bay. In addition, excellent exposures of classic, softer, desert sandstone and breccia in the Permian 'Red Bed' sequences are present around the inner area of the bay creating a juxtaposition of both deep time and habitats.

The marine Devonian limestones also include important Quaternary karst features

such as bone caves, which provide one of the longest records of Pleistocene events not only in South-West England but also in Western Europe. With three species, Homo heidelbergensis, followed by neanderthals and Homo sapiens found during the excavations, the caves were central to the pioneering work carried out in the nineteenth century and subsequent controversies about the antiquity of human beings. There are only two caves in the World where three or more different species of humans are found, and only one is a show cave;




a cave open to the general public, and that is Kents Cavern in the ERUGGp.

Whilst very few raised beach localities elsewhere in Britain have revealed so much palaeoenvironmental information as those in the ERUGGp, the juxtaposition of raised beaches and drowned forests provides important information about Pleistocene climate change.

The limestones have also created a range of habitats supporting plant communities and mammal species, both marine and terrestrial, of national and international importance. The shape of Tor Bay, which is controlled by the underlying geology, is also a designated Marine Conservation Zone with nationally important sea grass meadows.

In essence, the English Riviera UNESCO Global Geopark is a superb geological resource, covering 400 million years of geological time all within a compact area, leading to one of the



Exploring Kents Cavern.

highest concentrations of designated sites in the UK. A considerable scientific literature exists describing all aspects of the geology, much of which is historical, dating from the early nineteenth century. Crucially, however. the area was re-surveyed by the British Geological Survey and the publication of a new geological map has been accompanied by a booklet describing the area (Geology of the Torquay district, BGS, 2003).

Melanie Border, m.border@ englishriviergeopark.org.uk Professor Malcolm Hart, m.hart@plymouth.ac.uk

Permian deposits Roundam Head SSSI



The Vourinos Ophiolite (middle-Jurassic), a remnant of the Tethys oceanic crust.

Eroded palaeosols with hoodoo spires capped by less easily eroded rocks.

The geologic history of the Geopark Grevena-Kozani spans a billion years. Its oldest rocks are the oldest in Greece and include granodiorites and their metasedimentary hosts that were formed within the ancient Amazonian Craton. These merged into the greater continent of Pangea along with proto-continents of Europe and Africa ~ 300 million years ago. The rifting of Pangea (~250 million years ago in the mid-Triassic) is shown within rock formations of the Geopark. These include early oceanic abyssal cherts and manganese-rich carbonate, and volcanic ash. Continued rifting created the new Tethyan Ocean tectonic plate. The Tethys crust is preserved as the Vourinos Ophiolite (middle-Jurassic). This contains a complete lithospheric section extending from peridotite rocks of the upper mantle, through ocean

crust magma chambers, the dike swarms which fed the sub-marine volcanoes at the oceanic spreading centre, and the overlying sediment-covered, ocean floor. The Vourinos Ophiolite was emplaced over the European tectonic plate in the late Jurassic. During the time interval leading to our recent past, the subsurface movement of these tectonic plates created the mountainous regions of the Pindos These show scarring by glaciers in the ice ages, together with the formation of peri-glacial lakes and cataclysmic canyons throughout the terrain of the Geopark. Some of the youngest rocks in Greece include formations of colluvial deposits and palaeosols, some of which were partially buried and partially eroded creating "hoodoo" rock spires.



Anna Mpatsi, geoparkgrevenakozani@anko.gr Dina Gikas, geoparkgrevenakozani@anko.gr The suture that marks the collision between the Tethys plate with the European plate and the death of the Tethys Ocean.



The Holy Cross Mountains UGGp, **Poland - Europe**

From the Cambrian sea to the

lowest mountains in the Holy

Cross Mountains Geopark



Hong Kong UGGp, China - Asia HONG KONG GEOPARK 香港地質公園



Rugose coral from Upper Devonian of Wietrznia geosite.

> (Photo by J. Jedrychowski)

he geological history of the Świętokrzyski (Holy Cross Mts.) UNESCO Global Geopark, Poland, recorded in the sedimentary rocks and fossils, dates back almost 540 million years. This story began at the bottom of the Cambrian sea and its subsequent chapters took place in the sea and land environments of later geological periods, up to the Quaternary. A particularly rich geological record is associated with the Devonian. It was during this period of the Earth's history that the area of today's Holy Cross Mountains (including the Holy Cross Mts. UGGp) was located in the equatorial zone, on the shelf of the Laurussia continent, occupied by a shallow tropical sea. Huge masses of sediment mixed with the remains of thermophilic reef organisms gave rise to thick layers of limestone rich in fossils. These rocks are now perfectly visible in many geosites, especially in the former quarries (Kadzielnia, Wietrznia, Chęciny, Bolechowice) situated in the northern and central part of the Geopark. The history of the post-

The Paradise Cave geosite.

(Photo by Ł. Zarzycki)

to experience emotions in communing with the underground world, it is best to visit the Raj (Paradise) Cave, considered one of the most beautiful caves in Poland. The richness and variety of the dripstones in this cave delight every visitor. The clayey deposits in the Paradise Cave contain a unique record of the ice age. It is from here that the remains of two Neanderthal encampments dating back 50,000 years have been described. This brings us to the last chapter in the history of the Geopark, in which the relationship between humans and nature developed. This relationship is recorded in the form of stone tools and numerous remains of historical ore mining and quarrying. The material testimony of this history contains numerous examples of the use of rocks in the local architecture, in particular the Zamkowa Hill with the ruins of a medieval castle in Checiny, the Geopark.

exposures of which is the cultural and landscape symbol of folded Devonian rocks.

Michał Poros, michal.poros@geopark.pl

Devonian rock formations is also fascinating. The orogenic movements and subsequent terrestrial periods in the geological history of the Geopark have left a record in the form of various structures and phenomena. Tectonic folds and faults, hydrothermal mineralization as well as coarse-grained sedimentary rocks from denuded mountain ranges, testify to the eventful past of this area, especially during the Late Carboniferous and Late Cretaceous. A unique record of these phenomena can be seen in many geosites in the Geopark's territory, including: Miedzianka, Zelejowa, Czerwona Góra, Chelosiowa Jama and Ślichowice. Numerous karst forms, including caves, testify to the intensive dissolution of carbonate rocks by water in the subtropical climate of the Permian. Triassic, Palaeogene and Neogene. If you want

(Photo by M. Poros)

geosite a former

Ślichowice

ouarry with







Photograph showing the typical geomorphological feature of the High Island Formation. The hexagonal rock columns are well exposed along the long meandering coastlines and numerous islands. The shores at High Island are rimmed with steep sea cliffs. At some sites, the columns stand up to 100m above sea level.

At High Island Reservoir East Dam. the hexagonal columns display a combination of geological features and geological stories. where the S-shaped deformation was intruded by a mafic dyke

Dock columns elsewhere in the world are usu-**N**ally composed of dark grey basalt with low silica content. In contrast, the columnar rock formation of Hong Kong UNESCO Global Geopark, called the High Island Formation, is composed of light-coloured, silica-rich, rhyolitic volcanic rock with an up to 76% silica content. The columns are mainly pentagonal or hexagonal, estimated interesting to cover an area of over 100 km² (including submerged areas), with an exposed height up to 100 m, a total thickness of 400 m, and an average diameter of 1.2 m, with the largest specimens measuring 3 m.

The formation is the relic of an early Creta-



Spectacular rhyolitic columnar rock formation of Hong Kong

ceous supervolcano which produced a massive amount of volcanic material. Columnar joints were developed by thermal contraction in the volcanic materials deposited within the caldera. Widely exposed along the long meandering coastlines and numerous islands in the east part of Hong Kong, this formation is integrated with diverse coastal erosion landforms, such as sea cliffs, sea notches, sea caves and sea arches. Together, they make up Hong Kong UNESCO Global Geopark's most iconic geomorphological landscapes and world-class geo-wonders.

CHAN Yu-nam, yn_chan@afcd.gov.hk NG Sin-pan, alvin_sp_ng@afcd.gov.hk

With no natural barriers to offer protection, the east-facing coasts and islands meeting the sea fall victim to persistent wind and wave erosion. In this setting. the hexagonal rock columns are typically exposed in their true glory integrated with a wide range of coastal erosion landforms and breath-taking vistas.



Huanggang Dabieshan UGGp, China - Asia **Magnificent Geosites within Huanggang Dabieshan** Geopark





Obir dripstone

caves in the

Municiplaity

Eisenkappel/

Železna Kapla

are among the

most beautiful

Austria. Twelve

over a length of

approximately

5 km and were

completely by

chance during

lead and zinc

ore excavation

discovered

caves extend

natural cave

systems in

of Bad

CEOPARKKARAVANKEJKARAVANKEN Austria & Slovenia - Europe **Geodiversity highlights in the** crossborder Karawanken-**Karavanke Geopark**



he Karawanken-Karavanke UNESCO Global Geopark is a crossborder Geopark, located between Austria and Slovenia. It includes 14 municipalities, 5 Slovenian and 9 Austrian, and in the past. extends over an area of 1,067 km^2 with a population of 53,000 residents. In March 2013 Geopark Karawanken/Karavanke became the 54th member of the European Geopark Network (EGN). Its area is built up of an exceptional variety of sedimentary, igneous and metamorphic rocks from Ordovician to Miocene in age, which were formed during late Caledonian, Variscian and Alpine orogenic cycles over a time span of more

than 450 million years. Excep-



The 54 m Wildenstein Waterfall in the **Municipality of Gallizien** is one of the highest free-falling waterfalls in Europe.

Danxia (conglomerate and sandstone) Landform in Jiulongshan.

Zhengping)

Guifengshan

(Photo by Yang

Sone Tortoise.

uanggang Dabieshan UESCO Global Geopark (Huanggang Dabieshan UGGp), with an area of 2,625.54 km², is situated on the north bank of the Yangtze River to the northeast of Hubei Province, China.

With abundant geosites, Huanggang Dabie-(Photo by Hu shan UGGp contains not only a Precambrian metamorphic stratigraphic sequence, the oldest metamorphic rocks (Neoarchean basement metamorphic rock series from 2,800 million years ago) and other sedimentary and magmatic rocks, but also some tectonic sites with folds, faults and joints formed by crustal movement and plate subduction. Moreover, it harbours towering mountains formed by orogenic movement and uplift of the Earth's crust, and granite landforms of mountains, peaks and canyons formed by weathering and denudation, water erosion and gravitational collapse, all of which make Huanggang Dabieshan UGGp a field textbook and natural laboratory for the study of the Central Orogenic Belt of China.

> Huangtuling, ancient continental nucleus, with an outcrop area of 10 m², belongs to the Neoarchean 2,800 million year old hypersthene garnet biotite gneiss. As a type of metamorphic rock, the rock mass, which is commonly known as the Root of Dabie Mountain, is the key to the early evolutionary history of the Earth and is of

great scientific value.

The TTG rock series, which are composed of tonalite (T), trondhjemite (T) and granodiorite (G), represents the abyssal and intrusive granitic complex of an ancient continental nucleus 2,500 million years ago. The origin and cause of the TTG rock series are of great significance in understanding the evolution, accretion and reconstruction of the Earth's crust.

Eclogite is a kind of metamorphic rock formed within an ultrahigh pressure environment between 2.0 - 3.0 GPa (gigapascals). The rocks are composed mainly of garnet and omphacite, coesite and micro diamonds. It is the product of subduction during the collision of the North China Plate and Yangtze Plate during the Indonesian period 257-205 million years ago.

Muzidian (rock) Formation - Basic ultrabasic rocks, the combination of oceanic crustal material below the greenstone belt, is the product of syn-sedimentary igneous rock intrusion during the formation of the the greenstone belt. The rock is mainly amphibolite, the centres of some components consist of amphibole pyroxenite or pyroxenite. Epidotization is is a common process and adamellite of the Shengli gneissic granite suite is widely distributed in this setting. With strong migmatization, banded migmatite generally occurs interlaminated with a mass of granite or felsic veins, a small amount of pyrite appears in a fractured lattice.

Mesozoic granites are well developed in Huanggang Dabieshan UGGp. There are significant geomorphological landforms associated with the Yanshanian granite, and granite landforms featuring mountains, peaks and canyons. The typical granite landforms can be seen in the Tiantangzhai, Bodaofeng, Guifengshan mountain peaks.

Li Feng, hgdzgy@163.com

Longtan Gorge.

(Photo by Shu Shengoian





(SLO) and Obir (AT) area, and thus also for the rich natural, cultural and technological heritage. Among the geological features of the Karawanken-Karavanke UNESCO Global Geopark, the following are outstanding: - The deposit of Carnian crinoids in the val-

ley of the Helena stream (Črna na Koroškem), which is one of the three richest deposits of such fossils in Europe.

- The Mežica mine, one of five areas with lead and zinc ores of this type in the world. where heritage today can be discovered by a train into the mine, by bike or kayak.

- Deposits of the mineral Wulfenite in Mežica mine, which is the richest deposit in Europe and one of the best known in the world.

- The Topla zinc and lead mine (Črna na Koroškem), which is an important global example of the sedimentary formation of these ores in a supratidal sea.

- The classic deposit "locus typicus" of the mineral Dravite (brown tourmaline) in Dobrova pri Dravogradu, one of the five most

tional minerals were the basis for the development of mining in the Mežica

- Wildensteiner Waterfall in Gallizien, which is one of the highest free-falling waterfalls in Europe which also features red limestone rich in ammonite aptychi, remains of echinoderms and other fossils. - The coal mine in Leše (Prevalje), one of the largest and most modern coal mines of the time in Slovenia, which exported coal to the most important ironworks in Europe.

The most important objective of the Karawanken-Karavanke UNESCO Global Geopark is the conservation of listed and other geological and natural resources, in the territory of 14 municipalities, the promotion and interpretation of the exceptional natural and cultural heritage.



The Mežica lead and zinc mine was one of the last lead-zinc mines in Europe that was still operating at the end of the 20th century. Today the mining heritage here can be discovered by train, bike or even kayak.

important deposits in the world.

- The Periadriatic fault system, one of the most important elements in the collision between the Adriatic lithospheric microplate and the Eurasian lithospheric plate.

- The Obir Dripstone Caves (Bad Eisenkappel/Železna Kapla), the most beautiful natural dripstone caves in Austria. which were discovered completely by chance while excavating lead and zinc ore.

- The slopes of dark-grey pillow lava in the Obir Gorge (Bad Eisenkappel/Železna Kapla) and volcanic rocks at Smrekovec (Črna na Koroškem), which are proof of former volcanic activity in the area.

- The numerous mineral water springs in the area of the fault zone between Jezersko (Seeberg) and Bad Eisenkappel/ Železna Kapla.

Dr. Darja KOMAR, darja.komar@geopark.si Mag. Gerald HARTMANN, gerald.hartmann@geopark-karawanken.at Mag. Mojca BEDJANIČ, mojca.bedjanic@zrsvn.si Mag. Suzana FAJMUT-ŠTRUCL, suzana.faimut@podzemliepece.com

Katla UGGp, Iceland - Europe **Drumbabót Geosite**

The Drumbabót geosite is a remarkable geosite

in Katla Geopark that not many are aware of.

At first glance, the geosite looks just like a nor-

mal, sandy, riverbank. Once you have a closer look,

however, the magic of this place comes to light,

and one of the most important geoheritage sites

in Iceland is revealed. The site itself was exposed

in 1990, when erosion caused by flooding in the

River Þverá revealed numerous, well preserved

about 25 hectares and all the stumps that have

been studied are examples of birch trees (Betula

pubescens). They all tilt slightly towards the west

or south-west, but are unbroken, and the bark on

many of the trees is remarkably well preserved

with no observable damage. The trees are be-

lieved to have been about 60-100 years of age

Tindfiallajökull to the north-east, Katla to the east

and Eyjafjallajökull to the south-east. All three sys-

tems have an ice-covered central volcano that can

cause a glacial outburst flood (jökulhlaup) during

sub-glacial eruptions. At least eleven glacial out-

burst floods are known to have crossed the area

and the youngest of these floods is believed to

Three volcanic systems are close to the site.

The area where the stumps are found covers





Kütralkura UGGp, Chile - S. America The geodiversity of the Kütralkura Geopark sustains touristic and educational evolution of Southern Andes



he Kütralkura UNESCO Global Geopark (UGGp) is located in southern Chile, in the Araucania Region, and is characterized by its great geodiversity set in a mountain environment. The subduction of the Nazca oceanic plate under the continental South American Plate generates the formation of the Andes mountain range and a chain of active volcanoes associated with a large fault zone known as Liquiñe-Ofqui. This fault zone produces north-south oriented valleys that were eroded by glaciers that reached their maximum extensions approximately 20,000 years ago. In these valleys, there are numerous hydrothermal sources, several of which have tourist infrastructure. Glaciers can be seen on the high peaks of the volcanoes.

The geodiversity of the Kütralkura UGGp records intense and relatively continuous magmatic activity from 300 million years ago. Periods of greater activity are recognized during



Eroded ignimbrite deposits of the Mitrauquen Formation (9 million vears old) located in the Lonquimay.

(Photo by Juan Carlos

Gedda)

Lonquimay (rigth) and Tolhuaca (left) volcanoes hehind mountains with Araucaria araucana trees growing in the high altitudes.

(Photo by Vicente



have caused the destruction of the birch wood-

land. The flooding probably caused a rise in the

groundwater table, ultimately drowning the birch trees since their roots cannot survive submerged

in water. Analysis of the sediments transported

by the flood indicate that it originated from Katla

been identified by using dendrochronology. In the

year 775 there was a large solar flare that caused

an increase in tree growth, identifiable in the tree-

rings of the stumps found at Drumbabót. The year

that the trees died, 822-823 AD, can be calculated

from the number of tree-rings found in the stumps.

C-14 dating of both the soil layer and the stumps

and evidence from ice cores from Greenland have

The uniqueness and preservation of Drumbabót

is clearly remarkable, and thus the geoheritage

value of the site is very high as it is the only known

palaeo-forest in Iceland to have been destroyed

by a glacial outburst flood. The protection of the

site itself is, however, a challenge. Firstly, due to

events that lead to erosion, such as weather, wind,

migrating river paths and flooding, and secondly

due to pressure from tourism. The Geopark, along

with other agencies in Iceland and the landowners,

are working on further legal protection for the site

which will hopefully lead to better preservation of

the site for future generations and contribute to

the understanding of this remarkable geosite.

Jóhannes M. Jóhannesson.

The exact year when the trees died has recently

Volcano

yielded similar results.

Berglind Sigmundsdóttir, Manager of Katla Geopark, next to two tree stumps at Drumbabót, which show the direction of the flood water that killed the forest. In the distance. the three volcanic systems of Tindfjallajökull (distant left). Katla (distant centre). and Eyjafjallajökull (distant right). The large sand ripples that form in the area can be seen as well, with wind erosion exposing more of

the stumps

A tree stump at Drumbabót. The well-preserved bark, which was recently unearthed, can be seen The upper part of the stump has started to weather away. 6 cm lens cap for scale.

Tree stumps at Drumbabót. Most of the

stumps still have some bark preserved at the base, but

the upper part

away.

tree stumps.

when they died.

of the stumps is already eroding





activities about the geological

the Jurassic-Cretaceous, and from the Miocene to the present. In addition, deposits from Jurassic ancient marine basins are found close to a volcanic arc. The geological record of the Miocene together with fossils present show the existence of a coastal marine environment to the west and lacustrine basins to the east. The most recent geological record of the territory includes various volcanic deposits from the Longuimay, Llaima, Sollipulli, Quetrupillán and Lanín volcanoes. Some huge eruptions produced ignimbrites that covered large areas of the territory.

This fascinating geological history is recorded in more than 100 geosites, which are distributed over an area of more than 12,000 km². Most of these sites of geological interest can be found on the website www.kutralkura. cl. The presented scientific information is the result of collaborative work between local guides and professionals specializing in the natural and cultural heritage. Additionally, on this platform you can view general information about the GMU Kütralkura, along with the wide variety of geotourist products offered in the territory. The geodiversity of this Geopark supports various educational activities related to geological hazards and climate change.

Gabriela Tascón Fuenzalida, gabriela.tascon.f@gmail.com, Sebastián Núñez Aillon. sebastian.nunez.aillon@gmail.com, Manuel Enrique Schilling Danyau, manuel.schilling@uach.cl, Patricia Herrera Pintor. phpintor@gmail.com. Erika Alvarez Cortez, Erika.alvarez@umayor.cl

Llaima volcano located at the Conguillio National Park in the center of the Kütralkura UGGp. It has a height of 3,215 meters above sea level and is considered the second most active in the country.

(Photo by Gabrie

Lauhanvuori - Hämeenkangas UGGp, **Finland - Europe**

A geodiversity hot spot in

Lauhanvuori - Hämeenkangas



Lesvos Island UGGp, Greece - Europe GEOPARK Geodiversity in Lesvos Island Geopark



sandstone forms large boulder fields in the perimeter of the formation. (Photo by Sann Ratilainen / Metsähallitus).

____of high geodiversity. The hill, rising 231 m above sea level, is one of the few inselbergs in the Fennoscandian shield and it hosts a wide range of geological formations within an area of approximately. 60 km². The geodiversity is, however, veiled by the size of the area and the nature of the formations. Lauhanvuori has been protected as a National Park since 1982 largely due to its geological diversity.

The bedrock in Lauhanvuori consists of a 1.9-billion-year-old porphyritic granite, representing the deep roots of the ancient Svecofennian mountain range. The intrusion is one of the largest Svecofennian granite intrusions. The surface of the granite is deeply weathered, and fresh rock can mainly be seen in the tors on lower parts of the hill. Much of the 10 km thick weathering and erosion occurred during Proterozoic times and the land surface level in the lower part of the hill represents the Sub-Cambrian peneplane.

The bedrock is covered by a sandstone formation with a maximum thickness of several

Wetlands are an important element of both geodiversity and biodiversity in Lauhanvuori

(Photo by Tea Karvinen Lauhanvuor lämeenkanga UNESCO Globa Goonark



26 GEOPARKS - NTERNATIONAL GEODIVERSITY DAY

auhanvuori hill in Western Finland is an area tens of metres. Trace fossil evidence suggests an Ediacaran maximum age, but a reliable minimum age is yet to be established. Only a few outcrops of the sandstone are known. However, boulder fields situated in the perimeter of the sandstone layer provide excellent exposures of the rock and associated sedimentary structures. The Sandstone of Lauhanvuori was used as raw material in the millstone industry in the 19th century.

> Above the sandstone lies a several tens of metres thick Quaternary soil with layers representing several glacial events during the Pleistocene. The surface below the highest Post-Glacial water level (ca. 203 m above sea level) which was winnowed to sand and gravel, creates an exceptionally large catchment area for perched ground water. This has produced a diverse wetland system on the lower flanks of the gently sloping hillside, including springs, seepage surfaces, seasonal wetlands, lakes, a variety of different mires and streams. The waters of Lauhanvuori are home to wild brown trout (Salmo trutta).

> The summit of Lauhanvuori is covered by till formed during the Weichselian glaciation. The soil is rich in fine particles and nutrients and the summit area hosts a lusher vegetation than the slopes. The summit area has been known as a good place to cultivate potatoes in the past due to the absence of summer frost.

> Geodiversity and its connection to both biological and cultural diversity in Lauhanvuori is easily explored at geosites along the trail network of the National Park. The area is managed by Metsähallitus, Parks and Wildlife, an important partner of Lauhanvuori - Hämeenkangas UNESCO Global Geopark.

Pasi Talvitie, pasi.talvitie@lhgeopark.fi

Lauhanvuori



vears.

The largest known standing petrified trunk of a sequoia tree.

An impressive

petrified root

system in the

Petrified Forest.

area of the

ago.

The long geological history of Lesvos Island UNESCO Global Geopark is reflected by its complex geological structure and the large number of geosites, such as volcanoes, hot springs, important fossiliferous sites, faults, waterfalls and coastal landforms, which are significant evidence of the geological history of the Aegean area over the last 300 million

Western Lesvos is dominated by the Petrified Forest, characterized as a 'Protected



The preservation of the Petrified Forest is closely linked with volcanic activity in the Northern Aegean region during the Lower Miocene approximately 20 million years ago. At this time the forest was buried during a volcanic eruption by ash and lava. The large number of standing petrified trunks in growth position with their root systems intact is characteristic of an autochthonous petrified forest. Systematic excavations in the parks of the Petrified Forest have revealed unique fossils which form archives of the Earth's history and the evolution of the life of the past. They are also indicators of the climatic conditions, the palaeo-environment and the palaeo-geography of the Aegean.



The remains of an impressive petrified tree trunk found under water.

Natural Monument'. It is one of the finest and rarest geosites in the world. Remains of fossil plants, declared as a Protected Natural Monument, have been found in many localities on the western part of Lesvos Island. The fossilized plants in Lesvos are the silicified remains of a sub-tropical forest that existed on the north-west part of the island 20 million years

Konstantina Bentana, Nickolas Zouros, Ilias Valiakos, lesvospf@otenet.gr

Longhushan UGGp, China - Asia **Geography and Geodiversity** of Longhushan Geopark



Danxia Peak

Cluster, PaiYa

Stone, A long

period of

erosion and

joints in the

originally

relatively

surface

solution along

complete and

flat mountain

produced stone

walls and stone

various heights,

together made

peaks, stone

pillars with

shapes and

sizes. which

up the peak

clusters.



Danxia natural bridge, Elephant Trunk Hill. Erosion by water and solution along groups of joints in a stone girder resulted in small vertical caves. Continuous erosion and solution with the enlargement of the caves combined to produce the Danxia natural bridge in the shape of an elephant's trunk.

28

GEOPARKS - NTERNATIONAL GEODIVERSITY DAY

he Longhushan UGGp(UNESCO Global Geopark), covering an area of 996.63 km². is situated on the northern piedmont of the Wuyi Mountain Range in the northeast of Jiangxi Province, southeast China. It boasts spectacular Danxia landforms, eye-catching peaks and unusually-shaped rocks, such as the Fairy Maiden Rock. Elephant Trunk Hill. and Turtle Rock. The geoheritages of the Geopark feature Danxia landforms, as well as volcanic landforms, sedimentary structures and type sections. The Longhushan UGGp is the birthplace of Chinese Taoism which has had a profound influence on Chinese culture and even on current Chinese society. The Longhushan UGGp is famous for Danxia landforms, the Cradle of Taoism and the cliff burial culture of the Spring-Autumn Period. The Geopark is located on the Beihai-Sha-

oxing Paleo-suture where the Yangtze and Cathaysia Plates collided. This suture controlled the red Xinjiang Faulted Basin which is oriented primarily in an east-west direction. The Danxia landform is the main landscape resource in the Geopark. with an area of 4/5of the total area of the Geopark. There are a complete series of Danxia landforms ranging from juvenile through mature to mature stages in the Geopark. These consist of Danxia peak clusters with flat tops and steep faces, hoodoos and mesas with round tops, and coexisting Danxia peak clusters, hoodoos, isolated peaks and kopies, respectively. Mature stage Danxia landforms predominate in the Geopark, especially those in the late mature stage which are typical. It reflects the full information of the Danxia landform's evolution. Tectonic erosion is the main reason for their formation; other processes such as current scour and erosion, corrosion, collapse, illuviation, and corrosive weathering and collapse also play a part. There are 23 types of landform including stone castles, red walls and cliffs, hoodoos, Danxia peak clusters, stone girders, stone walls, hoodoo columns and caves.

龙虎山联合国教科文组织世界地质公园地质多样性

Fang Ren, Jieting Fan, 23270643@qq.com



shaped Valley.

A view of the

Five Old Men

中国庐山

angxi Province, China, borders the third longest river in the world, the Yangtze River, and Poyang Lake the largest fresh water lake in China. In 2004, the Geopark became one of the first members of Global Geopark Network.

Mt. Lushan is well-known for its unique and complex multi-genetic landforms created by Quaternary glacial erosion and landforms typical for eastern China that were produced by fluvial erosion and deposition. The landforms of this block mountain are closely integrated with botany. culture and history.

Lushan UGGp has areas of fantastic natural beauty, including dense forests, running streams, waterfalls, gorges, ridges and peaks. Villas of Chinese and western architectural styles are scattered among the mountains, where five religious cultures coexist in harmony. Its strong historical inheritance and the deep Chinese and western cultural roots make Mt. Lushan a culturally sacred mountain.

Tourists will notice that most of the mountain's rocks are composed of Neoproterozoic sandstone, the Liantuo Formation, which formed about 800 million years ago when the Lushan area was occupied by a shallow sea. Over millions of years the sediment and sand from the sea combined and hardened forming the sandstone of present-day Lushan.

Mt.Lushan experienced two tectonic - metamorphic -magmatic events associated with granite intrusions in Neoproterozoic rocks. The first event dated at approximately 127 million years ago was associated with fold deformation (the Lu anticline) Peak. in response to the syntectonic intrusion of granite.



The Lushan block mountain, formerly interpreted as horst fault block mountain bounded by normal faults, is reinterpreted in the recent investigation by Han et al (2021) as an extrusion structure bounded by a low angle normal fault in the west (Lianhuadong fault) and a reverse fault in the east (Xingzi fault) both dip in a WNW direction. Mt. Lushan is situated on the upthrown footwall sides of the boundary faults which define a wedge-shaped structure with a normal fault at the top and a thrust fault at the base. The estimated 13 - 33 million years required to

Lushan UGGp, China - Asia **Geodiversity of Lushan Geopark**

The second event involved the contemporaneous development of an eastern ductile shear zone and granite intrusion at approximately 100 – 110 million years ago (Han et al, 2021)

erode the hanging wall of the Xingzi fault to its present level suggest that Mt. Lushan was uplifted during the Miocene Epoch. The uplift is attributed to the generation of the vertical extrusion structure in a tectonic compressional regime in response to Pacific plate movement.

About 3 million years ago, during the Quaternary Glaciations Period, thick ice covered the high peaks of Lushan. This ice moved downwards shaping different landforms on its way: U valleys, hanging valleys, cirgues, and horn peaks. The present-day Rugin and Lulin Lakes were firn basins.

There are many interesting phenomena in Lushan connected with its geological history. For example, the mountain's delicious potatoes and fragrant Cloud and Fog Tea are products of the geochemical characteristics of its soils. The sweet water mountain springs together with many Chinese medicinal herbs are products of Lushan's unique geology.

Over the course of millennia the sea has been transformed into a beautiful mountain. The long and rich geological history has brought us extraordinary plants and landscapes. Lushan is truly a living geological textbook!

HUANG Tao, lsht0321@foxmail.com

Reference: Han, Zhiyong, Pan, Rouxian, Li, Xusheng,Liu, Yujia,Li, Yufang and Wang, Xianyan, 1921. Burial ages imply Miocene uplift of Lu Mountain in East China due to crustal shortening. Frontiers in Earth Science, Volume 9, id.127 (March 2021), DOI: 10.3389/feart.2021.634105

Rugin Lake in Autumn.



Maestrazgo UGGp, Spain - Europe **Singular Geological Elements** of the Maestrazgo Geopark

The Geodiversity Day 2022 poster

for the Maestrazgo UGGp contains

71 Geosites of interest for different

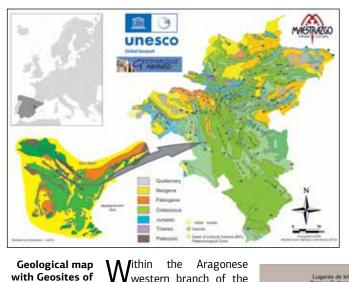
disciplines of geology, such as

palaeontology, stratigraphy,

tectonics, geomorphology,

petrology or mineralogy among

others.



V western branch of the

Geological map with Geosites of the Maestrazgo Iberian Mountain Range, UGGp (Spain) in the eastern part of the NW-SE Iberian Mountain Range the Catalanides at their eastern and southern extremes, through the Maestrazgo area.

formed during the Alpine Orogeny, the geological heritage of the Maestrazgo UNESCO Global Geopark that link up with (UGGp) is composed of a great variety of remarkable geological elements. It is essential that the variety of landscapes, rocks, minerals, fossils and geological formations within the Geopark are preserved as part of the natural wealth of our planet Earth. The destruction of the heritage is irreversible and represents the loss of a part of the Earth's memory. Therefore the research, conservation and dissemination of this heritage is

the responsibility of the Maestrazgo Geopark and has been promoted for some time. With more than two decades as a Geopark, its origin dates back to 2000, when four European

territories including Maestrazgo agreed to create the European Geoparks Network (EGN) as a system to promote regional development by using unique geological resources through responsible geotourism. Moreover, this UGGp includes within its boundaries the Aliaga Geological Park, the first to be established in Spain in 1993.

The current inventory of the Geopark, with 71 Geosites, which includes 37 sites inventoried by the Government of Aragon Catalogue (Decree 274/2015). Four sites (Órganos de Montoro, Crystal Caves, Pitargue River valley and spring, and La Fonseca Natural Bridge) are declared as Natural Monuments (Natural Network of Aragon, Government of Aragon).



We are referring to a Geopark with a huge geodiversity that includes two Geosites of International Relevance according to the Global Geosites Programme of the Geological Survey of Spain (IGME). These

include the Jurassic-Cretaceous dinosaur sites in Galve (FC006) and the Mesozoic series of Gúdar Range in the Maestrazgo Area (MZ0049) which includes seven stratotype sections.

The presence of 16 new genera and more than 100 new fossil species discovered and described within the Maestrazgo UGGp territory deserves special mention. These include the first new dinosaur. Aragosaurus ischiaticus, described from Galve and Trachyaspis turbulensis, the first Mesozoic turtle described from Gargallo. The long list of palaeontological sites associated with dinosaurs includes 76 catalogued palaeontological sites, six of which were protected as Assets of Cultural Interest (BIC).

As a supplement, this Geopark has a large number of Assets of Cultural Value including 10 historical Sites, 21 monuments and more than 600 archaeological sites. Six of the Rock-Art Sites are part of the UNESCO World Heritage Designation (Rock Art of the Mediterranean Basin on the Iberian Peninsula, 1998). Moreover, there are two items included within the UNESCO Intangible Cultural Heritage List in the Geopark. These are the Art of drystone walling, knowledge and techniques and the Tamboradas drum-playing rituals.

Luis Mampel Laboira, mampel@fundaciondinopolis.org Ángel Hernández Sesé. info@geoparguemaestrazgo.com



MAESTRAZGO

(Photo by Nebulosa Gráfica & Parque Cultural Maestrazgo)

Aragon).

Aerial view of Arclusaz syncline, in Urgonian Limestone. Photo by Rectimo

aviation

Parc naturel

du Massif des Bauges

The medieval village of Albysur-Chéran, built with Miocene molasses.

> (Photo by Millimetrage).





eodiversity is a great way of getting the Upublic interested in geo-heritage and what it tells us about our world. It helps us to appreciate the richness of landscapes and to understand the uses and scarcity of mineral resources Its revelation can thus help us to reconnect

Man and Earth, as the motto of the geoparks enjoins us to do. It is a sensitive, aesthetic and emotional approach that can help us to bring the public to an understanding of the dynamics and resources that the Earth offers us.

For the Massif des Bauges UNESCO Global Geopark, the Geodiversity Day initiative is also an opportunity for better collaboration between UNESCO Global Geoparks and to be more effective in our joint or individual communications. It is a question of positioning our Geopark in its entirety: showing that we are a particular witness of a unique history; that our rocks, of the same age or type, are found in different territories and bear witness to one and the same history. Man has had similar uses for mineral resources throughout the ages. Today's ease of trade and globalisation have made us lose sight of this link with these resources, with the origin, the specificity and often the rarity of these

30 GEOPARKS - NTERNATIONAL GEODIVERSITY DAY

Massif des Bauges UGGp, France - Europe

resources.

The exploitation and transformation of iron plunges us into the human history of our territory. But to interest the public in the origin and location of the deposits plunges us into the geological and climatic history of the Earth.

Our Jurassic and Cretaceous limestones are part of our identity, but we share them with other geoparks where they are also a part of the landscapes of the Chablais UNESCO Global Geopark or the Causses du Quercy UGGp. We also have our ochre sands, as in the Luberon UNESCO Global Geopark. Our molasse rock sequence shares the same origin as that of the Haute Provence UNESCO Global Geopark.

Linking outcrops of the same age or of the same origin across the nation, Europe or the world can give meaning and connection to all the peregrinations of our fellow inhabitants on our territories. The creation of a support or a shared information base would allow each geopark to be more efficient and visible. It would enable the UNESCO Global Geopark to be a key player in the reconnection of the links between man and the Earth.

Christophe Lansigu, c.lansigu@parcdesbauges.com The Trélod and dent de Pleuven, a prominent summit in the Massif des Bauges UGGp.

(Photo by Millimetrage)



Mëllerdall UGGp, Luxembourg - Europe **The Geodiversity of Mëllerdall** Geopark





The up to 100 m thick unit of the Luxembourg Sandstone developed during the Lower Jurassic (Hettangian).

Photo by NGPM, U.

Relevant UNESCO Global Geopark is locat-ed in the east of the Grand Duchy of Luxembourg and on the NE rim of the Paris Basin. The region's sedimentary rocks were deposited from the Early Triassic to the Lower Jurassic in a depression between the London-Brabant Massif and the Rhenish Massif. An alternation of sandstones, marls, dolomites and limestones of in total about 500 m in thickness was deposited in continental and shallow marine environments. The up to 100 m thick Lower Jurassic sand

body of the Luxembourg Sandstone forms one

of the most impressive sandstone landscapes

Groundwater rich in iron and salt emerges from the red sandstone rocks of the Buntsandstein group. Photo by NGPM, B.

in western Europe. It developed during the Hettangian and Sinemurian as a tidally-influenced offshore sandwave complex in a shallow-marine environment in the vicinity of the coastline of the Ardennes mainland. It is a guartz sandstone with calcareous cement, spatially limited and intercalated as a lenticular body in the Lorraine normal facies, which is in the wider area gener-**Lower Triassic** ally blueish grey, fine grained, marly and locally calcareous. As a result of the diagenetic redistribution of calcite and thus different content of the calcareous matrix within the unit, more cemented components are classified as calcare-

ous sandstone and the less cemented parts as sandstone. An abundance of sedimentary structures can be seen on the rock faces. Spherical or ellipsoidal cavities formed due to the complete dissolution of more calcareous components or by honeycombed weathering. The formation of calcareous tufa by the recrystallization of dissolved calcite can be observed in several springs.

The Luxembourg Sandstone has long-term discharge and excellent filtering capacities and provides an essential reservoir for drinking water, enabling the region to be nearly selfsufficient in this respect. Smaller groundwater reservoirs above marly interlayers within the Luxembourg Sandstone unit, in dolomitic and calcareous beds inside the marly units or in other sandstones yield a broad spectrum of different ground waters with complex interactions in the region.

The alternation and inclination of the rock units was a basic prerequisite for the formation of the region's small-scaled cuesta landscape, which developed since Neogene times. The Mesozoic strata were epigenetically dissected by rivers and creeks, exposing high cliffs in the Luxembourg Sandstone and in dolomites on the valley slopes. A large number of geomorphological forms (mainly fluvial and gravitational) relate this geomorphological story and describe the vividness of the geological processes which were active especially during the Pleistocene.

Due to their sediment and pollen content, small and often water-filled depressions in marly strata ("mardels") are very interesting for palaeoecological and palaeoclimatic studies. Their development is explained by the dissolution of gypsum or limestone lenses or beds embedded in the marly strata, and by the subsequent lowering of the surface.

Birgit Kausch, birgit.kausch@naturpark-mellerdall.lu Photo by NGPM, B.

A Mardel

developed in and

of the Middle

Trassic Keuper

and sediment.

group, a trap for

quaternary pollen

gypsiferous marls





The Mudeungsan Geopark, located in the south-

western Korean Peninsula, shows a wide range of geological periods from the Precambrian Period to the Cenozoic Era, and includes various geosites such as colonnades, a dinosaur fossil site, periglacial sites, and mixed geology-culture sites. The major geosites of the Geopark. Mudeungsan Mountain, which formed during late Cretaceous (87-85 million years ago) are well-known for the globally rare, large-scale colonnade structures with widths of up to ~ 7 metres. Most of the columnar jointed collonades are broadly distributed in the upper region of the Mudeungsan Mountain (> 750 metres above sea level) and are composed of dacitic tuff (defined as Cretaceous 'Mudeungsan Tuff'; Lim et al, 2015). In addition to the volcanic structures, the Seovu-ri Dinosaur Fossil Site has the most extensive and diverse theropod trackways in South Korea. One unique trackway shows that theropods increased their stride lengths to achieve maximum speed when running Bo Seong K. and Huh M. 2010). Recently, fossil footprints proving that pterosaurs lived in groups were also discovered here for the first time in the world (Jung et al, 2022). A series of prone and leaning statues of Buddha in Unjusa (Temple) show weathered structures of the wellstratified pyroclasts, reflecting ordinary people's religion during the Late Chosun Dynasty (14th century). In addition, the Hwasun Dolmen Site, designated as a World Heritage Site by UNESCO in 2000, has 596 Dolmens made from welded tuff. This site is useful to reveal the prehistoric burial cultures in the southern Korean Peninsula.

In addition, interesting geosites were newly discovered during the process of continuous research to identify the geological value of the Mudeungsan Geopark. One of these is a site, in the middle of Chuwolsan Mountain located in Damyang County, with rocks with orbicular structures. Both the orbicular structures and the intervening matrix consist of rhyolite with the same composition. However, the formation process has not yet been clearly

Seoyu-ri

Dinosaur Fossil

Footprint site.





identified. Since this is a globally unidentified rock type, it is expected that, with continued research, this will become another world-famous attraction. The Damyang Wetland is another new geosite. This inland wetland is characterized by well-preserved ecological features. However, geological studies revealed that the shape of the river changed due to changes in water level in response to past climate change. As a result of the sediment study, pollen was also found, so it was possible to know the types of plants that lived during various periods of time.

The geodiversity in the Mudeungsan Geopark creates a very interesting territory which is in harmony with nature, history, and culture. Through this, we want to use it as a new opportunity for the development of the Mudeungsan area, which has been relatively slow in development.

Yeon Woo, Gwangju Greencity Office, Gwangju City, Republic of Korea, wy0923@korea.kr, minhuh@jnu.ac.kr Min HUH, Department of Earth Science and

Environment, Chonnam National University, wy0923@korea.kr, minhuh@jnu.ac.kr

References Bo, Seong Kim, and Min Huh. Analysis of the acceleration phase of a theropod dinosaur based on a Cretaceous trackway from Korea. Palaeogeography Palaeoclimatology Palaeoecology 293(1-2):1-8. DOI:10.1016/j.palaeo.2010.04.020 Jung, J., Huh, M., Unwin, D.M. et al. Evidence for a mixed-age group in a pterosaur footprint assemblage from the early Upper Cretaceous of Korea. Sci Rep 12, 10707 (2022). https://doi.org/10.1038/ s41598-022-14966-5

Lim, C., Huh, M., Yi, K. et al. Genesis of the columnar joints from welded tuff in Mount Mudeung National Geopark, Republic of Korea. Earth Planet Sp 67, 152 (2015). https://doi.org/10.1186/s40623-015-0323-y

Gwangseokdae Colonnade in Mudeungsan Mountain.

Ningde UGGp, China - Asia **Characteristics of typical** geological heritage in Ningde Geopark



The Baishuiyang

flat-bottomed

Covered by vast

shiny, sparkling

water, having

an extensively

wide and flat

riverbed, this is

the rarely-seen

Shallow Water

Square of the

Baishuiyang

flat-bottomed

riverbed.

riverbed.

and clear

Non nuoc Cao Bang UGGp, Viet Nam - Asia **Geodiversity in Non Nuoc Cao Bang Geopark**



Ban Gioc waterfall

Mountain Angel Eve

 $\mathbf{N}^{\mathrm{on}\ \mathrm{nuoc}\ \mathrm{Cao}\ \mathrm{Bang}\ \mathrm{Geopark}\ \mathrm{is}\ \mathrm{located}\ \mathrm{in}}_{\mathrm{the}\ \mathrm{north}\ \mathrm{of}\ \mathrm{Vietnam}\ \mathrm{and}\ \mathrm{covers}\ \mathrm{a}\ \mathrm{total}}$ area of 3,683 km². The Geopark is characterized by its complex geology and diverse mineral resources. In the Geopark, evidence for the geological periods Cambrian, Devonian, Carboniferous, Permian, Triassic, Cretaceous, Neogene and Quaternary were discovered.

Approximately 2,000 km² of the Geopark is a limestone area that was an ancient ocean hundreds of millions years ago. Different karst landforms represent a full cycle of karst evolution from the beginning to the senescent phase. Karst landscapes representing the mature and senescent phases including karst ranges, peak-cluster depressions, karst cones, tower karst, karst fields, etc. Other areas of Non nuoc Cao Bang Geopark, including terrigenous sedimentary rocks and magmatic intrusive-volcanic rocks, are also equally diverse and outstanding. They represent a long and complex geological history with numerous sedimentary disruptions, extinction events, the preservation of endemic palaeo-species, and magmatic-intrusive events associated with hydrothermal mineralization.

Different fossils were also found in the Geopark such as ancient corals in Nguyen Binh district, ammonites in Luong Luong, Ha Quang district, brachiopods in Minh Long, Ha Lang district, etc. These fossils are evidence of a



Mountain is characterized by thousands of fantastic peaks, rocks and caves. The towering peaks are rugged and steep; stone eggs are are similar in shape to human beings or to other

objects; corridor-or fault-style caves originating from rock fall and accumulation are secluded, tranquil and intersect one another. The flow-erosion-induced vertical rock fissures on the cliff walls are magnificent.

The riverbed of the Baishuiyang River is wide and flat with a length of 2 km. It is composed of bedrocks. The river is divided into upper, middle and lower parts. The middle part which is is 182 metres in width forms a vast shallow water square with an area of near 40,000 m² and is a wonderful place to enjoy the river and the water.

Flow erosion-generated caves and potholes are well developed in granites in the river valleys of the Baiyun Mountain area. In the 5,000 metres long river valley of the Chanxi Canyon, there are dense concentrations of caves and potholes. Some are house size others are as small as a cup. They range in shape from mortar, basin, urn and niche and can also occur as potholes caves and troughs. This rare and wonderful concentration of potholes and caves is a masterpiece created by water-flow erosion.

Mao Lingyun, Fujian Institute of Geological Survey, 66379915@gg.com



cluster stone egg landform. Taimushan Scenic Area is composed of rock peaks, rock forts, rock walls and rock pillars. These striking landscapes together with various shaped stone eggs create a beautiful scenic landscape. In addition, the lane valleys, fissure valleys. canyons and cave and potholed landscapes are also very

special.

Taimushan miarolite peak

> $N_{\rm ated}^{\rm ingde}$ UNESCO Global Geopark is situated in Ningde City, northwest of Fujian Province, China. The Geopark covers an area of 2,660 km², including four core areas of Taimushan, Baishuiyang, Baiyunshan, and Jiulongji. The Geopark is characterized by late Mesozoic granite and volcanic mountain landforms, modern river erosional landforms, as well as coastal and island landforms. In addition, the territory has an abundance of landscapes created by humans and wonderful ecosystems. It is therefore a large comprehensive Geopark.

> The tectonic movements that occurred during the late Jurassic and early Cretaceous (150 to 100 million years ago) triggered mass magmatic intrusions and volcanic eruptions in eastern China. These resulted in the formation of the famous Zhejiang-Fujian-Guangdong igneous-rock zone. The Geopark is located in the centre of the zone and therefore is one of the most typical and intense areas of the magmatic events. The park has typical volcanic strata, volcanic rocks, ancient volcanic structures, columnar jointed volcanic and intrusive igneous rocks, and a variety of very special intrusive rock consisting of alkali feldspar miarolitic granite. These events clearly show the formation, development, and evolution of the Mesozoic continental marginal active zone in southeastern China.

Chanxi Canvon potholes. In the 5,000m-long river valley of the Chanxi Canyon, the countless denselvdistributed potholes and caves are the masterpiece created by scour on the bed of a fast flowing

river.



The miarolitic granite-dominated Taimu

34 GEOPARKS - NTERNATIONAL GEODIVERSITY DAY



Phong Nam karst landscape

long-lasting geological process in the area of an ancient ocean that experienced periods of uplift. They are fossils of marine organisms living in a shallow sea under a hot climate therefore these fossils are valuable indicators of the geographical-geological conditions relating to an area of the Earth's crust.

Another feature that plays an important role in the geological evolution in Non nuoc Cao Bang UGGp is the evidence for fault activity in Cao Bang -Tien Yen deep fault. This fault is auxiliary to the well-known deep Red River fault zone, which is a manifestation of the collision between the Indian Plate and Eurasian Plate in South China and North Vietnam. Along this fault in Northeast Vietnam, including Cao Bang, the separation in the Earth crusts, 260-230 million years ago formed new oceans, together with orogenic and mineralization processes. The lateral movement along the Cao Bang - Tien Yen fault 56-5.33 million years ago triggered the appearance of a series of major lakes with alluvial fans, river mouths and swamps. The faulting also resulted in the formation of spectacular karst caves and waterfalls, such as Thang Hen lake system with turlough phenomenon, Nguom Ngao cave, Doi cave, and Ban Gioc waterfall, etc.

Lv. Doan Thi. caobanggeoparkvietnam@gmail.com

Salpausselkä UGGp, Finland - Europe **A Landscape Created by Water** in Salpausselkä Geopark



Sanqingshan UGGp, China - Asia The diversity of Granite landforms in Sangingshan Geopark



years old bedrock.

The main geological features of interna-

Global Geopark are the outstanding glacioflu-

vial landforms, which rest on a nearly 2 billion

The Salpausselkä ice-marginal ridges rep-

resent the best-known geological heritage of

Finland and hold a record of the prehistoric

climate change during the Younger Dryas pe-

riod, which occurred around 12,800 – 11,600

years ago, at the end of the last Ice Age. The

natural historical importance of the Salpaus-

selkä ridges is immense, as they are excep-

tionally well developed and reveal the con-

tinuous ice-marginal positions of the Younger

Dryas period, a system of ice-contact deltas

and other ice-marginal deposits. Together

with the long, distinct feeding esker chains the

Salpausselkä ridges form a unique example of

glaciofluvial landforms within the Geopark

area. These landforms consist mainly of sand

and gravel transported, sorted and deposited

by glacial meltwater streams during the melt-

ing phase of the Ice Age. They are central fea-

tures in the landscape of the area, along with

tional value in the Salpausselkä UNESCO

Pulkkilanharju Esker cutting across Lake Päijänne in Salpausselkä Geopark. Finland.

Photo by Johann Salpaussell

Nordic Ski World Championships in Lahti Sports Centre at Salpausselkä ice-marginal ridge in Salpausselkä Geopark. Finland.

(Photo by Lassi Häkkinen / City of

the plentiful lakes. Lakes developed mainly in the bedrock's fracture zones, which were eroded and deepened by the ice sheet and its meltwaters. The ancient bedrock can be seen in many places as impressive outcrops.

This scenic 'landscape created by water' tells a story of the power of water in shaping our environment, both in its liquid and solid phase. The Salpausselkä Geopark highlights that the landscape is also a significant source of water. The massive glaciofluvial landforms of the area are vitally important for their abundant, renewable reserves of groundwater, which can be enjoyed as naturally highquality drinking water. All of the tap water in the area comes from groundwater which is also an important natural resource for the region's strong food and beverage industry. Furthermore, the southern part of Finland's second largest lake Päijänne, which is situated in the Geopark, is the main water source for over a million people in the capital area. Protecting the valuable water resources is a major theme in the Geopark.

The hundreds of lakes within the Geopark area, along with the forest-covered ridges and hills, offer stunningly beautiful views and ideal surroundings for recreation, exploring nature, outdoor activities and geotourism. The key geological features and elements of the landscape, the ancient bedrock, the glaciofluvial landforms, the bodies of water, can all be seen and experienced at easily accessible sites. The distances from one attraction to another are short, and several geosites are situated along well-maintained marked trails. Waterways connect the whole area, providing excellent opportunities for paddling and boating. Many of the geosites are located within or close to the city and municipal centres and are accompanied by aspects and sites of rich natural and cultural heritage.

Kati Komulainen, kati komulainen@lahtiregion.fi. Tapio Kananoja, tapio.kananoja@gtk.fi, Jukka-Pekka, Palmu jukka-pekka.palmu@gtk.fi

Pirunkirkko rapakivi cliff in Paistjärvi Nature Reserve in Salpausselkä Geopark, Finland.

(Photo by Kati Komulainen / Salpausselkä Geopark)







Oriental **Goddess Peak** (Photo by Zhang

C angingshan UNESCO Global Geopark is rec-Sognized as a great example in Earth science. It records an Earth history spanning over 800 million years, including excellent examples of stratigraphical, petrological, tectonic, and geomorphological significance. The Geopark has rare biotic communities that evolved over more than 200 million years. There are varied, typical and centralized granite micro-landforms.

The Geopark is a mountainous area with a large granite base at its the centre. The microlandforms in the granite body are extensively developed, with 11 diverse forms, i.e., peak, peak wall, peak cluster, pinnacle, stone forest, peak pillar, stone cone, cliff, canyon, odd-shaped stone, caves and more. The micro-landforms of outstanding scientific value, are rarely seen in the granite landscape, and provide typical examples for studying granite micro-landforms and their evolutionary process.



A python slithers out of the Mountain

(Photo by Lian Shili)

est tonics

Management Committee of Sanqingshan Geopark, sqsdzgy@163.com



As the unique peak forest is formed by "Sanqingshan-style granite" which forms landforms easily and differs from other granite landforms in the world, it is named as the "Sangingshanstyle peak forest".

The differences between the Sangingshanstyle peak forest and others are as follows:

 High granite peaks or columns with spires on the top are densely distributed in a relatively small area, forming a unique granite peak for-

 There are a range of small stone cones and clints on the tops of granite peaks or columns. The area contains a variety of micro-landforms with remarkable odd-shape rocks.

 Granite landforms are combined with unique varieties of vegetation, clouds and mists creating a natural wonder.

· Granite landforms show vertical and regional zoning controlled by shape, location and tec-

It shows that "Sangingshan-style peak forest" is controlled by the shape, and location of a rock mass, cut by shallow structures and eroded by runoff. As a result, Sanqingshan Geopark is called a natural museum and textbook of granite geology and geomorphology.

Due to the "Sanqingshan-style peak forest", the Geopark comprises an outstanding assemblage of landforms of varying scales. The area is important because its geomorphic features are abundant, diverse and of high quality. Particularly special is the high concentration of granite micro-landforms, many of which are remarkably sculptured by natural processes. The landforms are of nine different types, known as overlapping peaks, peak walls, peak clusters, stone forests, peak pillars, cliffs, gorges and odd-shape rocks. The central park of 2,800 hectares includes 48 individual peaks, 89 odd-shape rocks, and 361 individual landforms of note.

A view of the Yujing Peak landscape.


Seridó UGGp, Brazil - S. America

The Seridó UGGp **Geodiversity that frames** the Brazilian 'sertão





Sobrarbe-Pirineos UGGp, Spain - Europe **Geodiversity in a mountain** environment in the Sobrarbe-**Pirineos Geopark**





(Photo by Silas Costa)

Translating the Brazilian 'sertão' is something difficult to make understood for those who do not know it. The 'sertão' is an entity, it is a way of life, it is a social construction, but also an environmental one. Very marked by the drought, but also by the richness of its culture and landscapes.

The Seridó UNESCO Global Geopark is located in the 'sertão' of Northeast Brazil. a territory of more than 2,800 km^2 with a population of over 120,000 inhabitants. Integrated within the International Geosciences and Geoparks Programme and the UNESCO Global Geoparks Network since 2022, it is a region with a geodiversity, and geological heritage, of scientific, educational, touristic and cultural importance. There are six municipalities: Acari, Carnaúba dos Dantas, Cerro Corá, Currais Novos, Lagoa Nova, and Parelhas.

The geodiversity is the result of an evolutionary process of over 2.2 billion years. The intrusion of plutonic rocks which were later subjected to metamorphism gave rise to the regional basement of the territory. The overlying Neoproterozoic metasupracrustal rocks, together with plutonic rocks that include a series of orogenic cyles within the so-called Brasiliano cycle, make up more than 70% of the territory. These rocks are associated with the break up of Gondwana during the Mesozoic Era.

Hydrothermal processes associated with granitic intrusions generated important scheelite (CaWO4) mineralization. The mineralization event

Training activity for teachers at Cachoeira dos Fundões Geosite, municipality of Carnaúba dos Dantas.



38



located at the Mina Brejuí Geosite is one of the largest in South America. The exploration of this ore promoted, even in the 1940s, the strong economic development in the region. Currently, mining activity continues, but the creation of a theme park and the inclusion of the geosite in the Seridó UGGp show that tourist and educational activities can also generate income.

The geodiversity of Seridó UGGp also contains

a record of one of the most recent examples of volcanic activity on the South American Platform. In the Vale Vulcânico Geosite, the main highlight is the occurrence of disjointed units columnar basalt with different angles of dip, ranging from horizontal to inclined, together with peridotite nodules. The volcanism that generated these structures is dated to 25 million years.

Mountains, hills, plains, depressions and valleys are some of the features represented in the the landscape, and are all elements of the geodiversity They are the products of the Earth's natural processes and tell the story of millions of years of evolution.

In addition to being an important component of nature, the geodiversity of the Seridó UGGp territory is a source of inspiration for its population, and its artists. It provides data for researchers from different disciplines and brings the community closer to its surroundings. It is not by chance that this 'sertão' community visits geosites and learns from nature the importance of its abiotic elements. This territory, therefore, has a unique geodiversity, to be celebrated and known by all visitors, researchers and interested parties.

Marcos Antonio Leite do Nascimento, marcos.leite@ufrn.br, Matheus Lisboa Nobre da Silva, nobre.mt@gmail.com, Marília Cristina Santos Souza Dias, mariliacssd@gmail.com, Janaína Luciana de Medeiros, janaina_ufrn_turismo@hotmail.com Silas Samuel dos Santos Costa. silas.costa.105@ufrn.edu.br.

Twentyfive million year old basaltic columnar iointing in the Vale Vulcânico Geosite, Cerro Corá municipality.

Photo by Marcos



n the heart of the Spanish Pyrenees, Sobrarbe-Pirineos UNESCO Global Geopark is the wildest part of the mountain chain.

While the northern area contains several high peaks, dozens of them over 3000 m above sea level., the south is composed of mild Mediterranean sierras. If there is anything characteristic about our Geopark it is its geodiversity.

From the Cambrian to Holocene, 550 million years gaze at us from our mountains. Many different types of rocks are present in the territory, exceptional sedimentary rocks include limestones and turbidites. The oldest rocks are mainly metamorphic and igneous in origin, created during the Palaeozoic at sites far removed from their present geographic position. But even now, inside the caves and in springs, new rocks such as speleothems and tufas are forming.

The Pyrenees are not the only footprint of plate tectonics in the area. The remnants of thrusts can be seen in the highest mountains, such as the Lardana Massif (3375 m). The whole territory was heavily deformed and uplifted during the Pyrenean orogeny, when Sobrarbe emerged from the former Pyrenean Sea. From the deepest sea floors to the continental fluvial deposits, the whole sedimentary



forms.



Our largest glacier, Monte Perdido, is experiencing climate change in our mountains.



record involves the emersion of the Sobrarbe-Pirineos. In addition a diverse set of tectonic structures reveals the evolution of the mountain chain. sometimes with unexpected folds like the large north-south anticlines, perpendicular to the main Pyrenean structures.

Due to intense erosion we can enjoy incredible rock exposures revealing the architecture of these mountains, together with a wide variety of land-

The highest areas are the kingdom of glacial features. Here the stories about the enormous glaciers that shaped the landscape during the Quaternary are revealed. Now, only two glaciers still survive in Sobrarbe's mountains. The still active periglacial and karstic processes are represented in different ways by rock glaciers, ice caves, and especially in three more than one kilometre deep endokarstic systems. The fluvial network expresses the relief of the whole Geopark. Large rivers, like the Cinca and Ara, with beautiful braided sections, are the main arteries. In addition, a myriad of small tributaries form hidden gems inside the mountains.

An awesome geodiversity to enjoy and protect!

Ánchel Belmonte Ribas, ajbelmonte@educa.aragon.es

Boltaña anticline, one of the main tectonic structures in the central Pyrenees has an unusual orientation.

Swabian Alb UGGp, Germany - Europe **From Jurassic sediments** to Karst phenomena, from volcanism to meteor impacts - the Geodiversity of the **Swabian Alb Geopark**



A limestone block that slipped into the volcanic vent at the outcrop of Aichelberg

(Photo by Sandra Teuber)

The Swabian Alb has an exciting Earth History, which produced the high geodiversity of the area and which can be experienced within the UNESCO Global Geopark.

During the Jurassic, 201 to 145 Million years ago, the area was covered by a tropical sea, where sediments were deposited. The resulting sedimentary rocks are the foundation of today's landscape and offer insights into our planet's past. In Holzmaden, famous for the Posidonia slate, Ichthyosaurs and other marine lifeforms tell the story of the Lower Jurassic period, which can be admired in a local museum but also in museums around the world, e. g. in the Natural History Museum in Stockholm. At Nusplingen, the worldfamous fossils of the so-called Angel-sharks, of ammonites and of a giant dragonfly tell the story of an Upper Jurassic lagoon. Similarly, the corals in the Riffmuseum in Gerstetten let you explore the Upper Jurassic underwater world.

In the Tertiary period, volcanic activity in the area of today's communities Urach and Kirchheim u. Teck led to the volcanic phenomena visible in the landscape. The Randecker Maar an important remain of a maar created by water-vapour explosions arising from the contact between magma and groundwater. Today, it is a nature reserve where the local wildlife can be observed. More common, however, are the remains of volcanic vents. Some of them are visible to hikers. At the outcrop in Aichelberg, a limestone block that slipped into a volcanic vent was preserved and can be admired today.



Karst spring Urspringtopf. (Photo by Iris

Another rather spectacular event happened in the Tertiary period – the meteor impacts at today's Nördlinger Ries and Steinheimer Becken. It created two craters, the smaller one is located within the Swabian Alb UNESCO Global Geopark. the larger crater was designated as Ries UNES-CO Global Geopark in 2022. In the Steinheim Basin, the central mound illustrates the dynamics of an impact event. Later, a lake formed within the crater. The fossil snails that originally lived in the Steinheim lake provide insights into evolutionary processes. It was here that Hilgendorf found evidence for Darwin's theory of evolution.

Visitors can further experience the karst landscape of the Swabian Alb. The limestone, originally deposited in the Jurassic sea, is subjected to karst processes so that a wide variety of geosites attract visitors. In twelve show caves, visitors can marvel about the size of these cavities and their richness in dripstones. At karst springs, people gaze in awe at the striking blue colour of the water. While a simple physical phenomenon - light scatters from the small particles dissolved in the water with the blue components dominating - the bright blue colour still magically attracts visitors. Dolines and dry valleys also illustrate how water contributes to the geodiversity of the UNESCO Global Geopark.

Sandra Teuber, teuber@geopark-alb.de Iris Bohnacker, bohnacker@geopark-alb.de Bettina Claass-Rauner, claass-rauner@geopark-alb.de Helge Stark, stark@geopark-alb.de



Taishan UGGp, China - Asia Geodiversity in Taishan Geopark



Rock cylinder with a barrelshaped structure.

Taishan UNESCO Global Geopark is located in central-western Shandong Province, China. Taishan, covering an area of 418.36 km² was approved as a Global Geopark in 2006. During the past 2.8 billion years, Taishan has experienced a series of dynamic and violent geological processes. Tectonic movements during the past 30 million years have played a decisive role in shaping the natural landscapes of Taishan. It is a classic area with the longest history of Early Precambrian Geological Research and the richest geological phenomena in China. It is the standard area for the Archean Palaeoproterozoic geological evolution in North China.

Due to its unique geotectonic position and the influence of tectonic movement there are many typical and peculiar geological and geomorphic features in Taishan. The Geopark is of great national and even international geological significance, including the Precambrian geology, a standard Cambrian sequence, neotectonic movements and its geomorphology. It is a natural geoscience museum.

1. Stratigraphical relics

The exposed strata of Taishan mainly include the Neoarchaean metamorphic supracrustal rock, the Palaeozoic Cambrian in the Zhangxia Gushan area, and the Cenozoic in the Shannan basin.

2. Rock relics The Taishan

The intrusive rocks of the Archaean Palaeo-Group complex proterozoic in Taishan are widely distributed, rock sequence.



Under the influence of tectonic movement, erosion and features associated with downcutting are prominent creating an undulating terrain with large contrasts in elevation. These created the majestic mountain scenery of Taishan, with a variety of eroded landforms and a number of amazing natural landscapes.



A fan shaped cliff.

accounting for more than 95% of the area. The lithology ranges from ultrabasic, basic to moderately acidic rocks, but consists mainly of moderately acidic granite and diorite. The scale of the intrusive rock masses varies. However, the rock mass is oriented mainly NW, which is mostly consistent with the direction of the regional tectonic alignment. The genetic mechanism for the formation of the intrusive rocks is complex, and the multi-stage processes of magmatic evolution are very obvious.

3. Tectonic relic

The geological structure of Taishan is very complex and involves the formation of folds and faults There are structures which formed during the Precambrian. Mesozoic and Cenozoic. Younger structures are superimposed on and transformed older tectonic structures producing an an extremely complex structural pattern. In the diabase porphyrite vein of Taishan, there are many horizontal rock cylinders of different sizes. In cross-section each cylinder is composed of many concentric rings and a core, which is called the "barrel structure". Globally this is a rare phenomenon.

4. Hydrogeological relics

The hydrogeological relics of Taishan are very diverse, involving rivers, lakes, ponds, waterfalls, springs and other features.

5. Geological and geomorphic relics

Ding Haiyang, tsdzgy@163.com

TERRA.vita UGGp, Germany - Europe Coal swamp, dinosaur island, shark sea – the high diversity of palaeo-environments in the TERRA.vita Geopark



Tianzhushan UGGp, China - Asia Geodiversity in Tianzhushan Geopark



Hanchangchong Geosite. also called Shuanghe. exposures of abundant rock types. It is one of the classic eclogite outcrops in Dabieshan orogenic belt.

Reconstructions

of the classic

Tianzhushan

UNESCO Global

Palaeocene

vertebrate

fossils in

Geopark.

ianzhushan UNESCO Global Geopark is located in Anging City, Anhui Province, P.R. China. It is connected with Dabieshan in the northwest and borders on the Yangtze River in the southeast, with a total area of 413.14 km². Tianzhushan Geopark is located in the eastern part of Dabieshan Orogenic Belt between the North China and Yangtze Paleo-Plates and the southern part of Tancheng-Lujiang Fault Zone. It is recognized internationally as an important example of an ultra- high pressure (UHP) metamorphic belt with the most abundant combination of UHP minerals and rocks in the world. The formation of the UHP belt records amazing geological processes involving the subduction of a Palaeozoic ocean and the progressive exposure of deeply buried rocks at higher crustal levels due to colliding continental plates. Within Tianzhushsan Geopark, abundant UHP metamorphic rocks have been discovered, including eclogite, jadeite quartzite, gneiss, marble, serpentinite and garnet peridotite, etc. The discovery of coesite-bearing eclogite was the third example in the world and the first example in Asia. The discovery of diamond-bearing eclogite was the second example from a metamorphic belt. The discovery of tourmaline-bearing eclogite in marble was the first case recorded in the world and the first example from the Dabieshan UHP metamorphic belt, the largest UHP metamorphic belt in the world

Tianzhushan Geopark is world-famous for its most beautiful granite landforms in the Tancheng-Lujiang Fault Zone. There are abundant granite peak clusters and peak forests in the northern part of the Geopark. In particular, the cave landscape formed by landslides and a collapsed stack of granite has been named as a "Tianzhushan type" landscape with collapsed and stacked rocks, represented by a Mysterious Valley. There are more than 50 peaks above 1,000 metres in elevation, and the main peak Tianzhu Park is 1,489.8 metres above sea level. In addition, 63 species of vertebrate fossils with Asian endemic characteristics have been discovered in more than 20 fossil sites within Tianzhushan Geopark, which gives Tianzhushan a unique position in research of the evolution of Palaeocene mammals. It is recognized as "one of the birthplaces of Asian mammals and a treasure trove of palaeontological vertebrate fossils". Sixtythree species of fossils include 13 species of reptiles, 2 species of birds, 47 species of mammals and one dinosaur egg species. The two most significant species are *Heomys* orientalis and Mimotona wana. They represent the ancestral species of rodents and lagomorphs (rabbits and hares), which originated in Asia and are represented in Tianzhushan UNES-CO Global Geopark.





The sedimentary rocks at **Piesberg contain** many fossils, such as this extinct treelike horsetail Asterophyllites.

Photo by A. Leipner).



past 300 million years of Earth's history are almost continuously exposed in an area of just 1,550 km² in the Northwest of Germany. TERRA.vita is a sedimentological Geopark, that was shaped by tectonic and glaciogenic processes and is characterized by unique palaeontological features. In each epoch of the Geopark's geological history unique paleo-ecosystems existed, that have been preserved as rocks and fossils. This special geology can be experienced at numerous geosites, in guided tours, on hiking and cycling trails or in museums. These are TERRA.vita's main highlights for each geological epoch:

From the time of the Carboniferous coal swamps, not only the anthracitic coal, but also many plants and large arthropods have been preserved as fossils. The rocks can be viewed in the Piesberg Cultural and Environmental Park and the fossils are exhibited in the Museum for Industrial Culture and in the Museum am Schölerberg.

The oxygen-depleted conditions of the Permian "Kupferschiefer" lagoon facilitated the soft-tissue preservation in archosaur and fish fossils. The rocks can be viewed at the TERRA.track Geological Educational Trail at Hüggel. Fossils from Schafberg are displayed in the LWL Museum of Natural History in Münster.

Dry, almost arid conditions caused the Triassic limestone mudflats of the Mid-Triassic to evaporate regularly. Yet they were full of life. Numerous ichnofossils can be viewed in the rock faces of the Silbersee Visitor Gallery and in the Botanical Garden of Osnabrück University.

The Dinosaur Tracks of Bad Essen-Barkhausen are the first Upper Jurassic sauropod tracks described worldwide and the first Upper Jurassic theropod tracks found in Central Europe. (Photo by T. Fischer).

> Herds of sauropods wading through shallow water along the beach, single theropods hunting, and marine reptiles swimming in the sea - the TERRA.vita area was an island ruled by dinosaurs in the Jurassic. The Dinosaur Track site Bad Essen-Barkhausen is an abandoned quarry, where visitors can view dinosaur footprints. A copy of the skull of the theropod Wiehenvenator, the "hunter from Wiehen Hills", is displayed at the TERRA.vita Information Pavillon in Bad Iburg.

> The Pyrenees' collision triggered the uplift of mountains in the TERRA.vita area, a geothermal event, and the deposition of sand- and limestones in a tropical sea during the Cretaceous. The weathering of the sandstone produced the bizarre formations in the Dörenthe Cliffs. The limestones can be best viewed along the Dyckerhoff Nature and Geotrail in Lengerich. Ammonites as large as truck wheels and other fossils are displayed in the Heimathaus Borgholzhausen and in the Natural History Museum in Bielefeld.

> Sharks ruled the primordial North Sea during the Palaeogene and Neogene. Their teeth can be admired in the HaiTec Centre of the Kuhlhoff at the Ankum Heights. This hill chain formed in the ice age due to the surge of a glacier. Mammoth and woolly rhinos inhabited the area during steppe conditions. The "age of humans" is reflected by the 5,000 year old megalithic tombs, countless burial mounds, the remains of the Varus Battle, the Plaggen soils, and the Westphalian Peace monument.

Tobias Fischer, Tobias.Fischer@Lkos.de

Explanation of the shark evolution in the HaiTec Centre of the Kuhlhoff Environmental **Education Centre** by exhibiting locally found

shark teeth.

42 GEOPARKS - NTERNATIONAL GEODIVERSITY DAY



Wen HUANG, Xiaoging CHENG, tzsgeopark@126.com

Tianzhu Peak, the highest peak in Tianzhushan, resembles a gigantic pillar propping up the heavens.

Troodos UGGp, Cyprus - Europe A unique geodiversity from a unique mountain in Troodos Geopark



Yuntaishan UGGp, China - Asia Geological Characteristics of Yuntaishan Geopark



1. Map of the Troodos UNESCO Global Geopark.

44

The Troodos UNESCO Global Geopark (TUGGp) is located in the central forested mountainous area of Cyprus with an area of 1,147 km². Its boundary, roughly delineated by the extent of the Troodos Ophiolite Complex (TOC), includes the most significant geological, ecological, archaeological, historical and cultural elements of the Troodos Mountain Range. It is considered to be the largest biotope of Cyprus, which hosts a rich and remarkable endemic flora and fauna co-existing in rare and protected habitats created by the unique lithology, topography and climate.

The birth of Cyprus is directly related to the formation and uplift of the Troodos oceanic crust, which was the result of a series of complex geological processes due to plate tectonics. It formed approximately 92-82 million years ago in the depths of the Neotethys Ocean by seafloor spreading. Subsequently, it was rotated and uplifted creating a dome structure due to the collision between the African and Arabian Plates with the Eurasian Plate.

It is very impressive that despite the 90° anticlockwise rotation, the large uplift to its present position and the diapiric elevation of its ultramafic rocks the Troodos retained all of its individual geological units in stratigraphic order creating a unique outdoor natural geological laboratory where every section on the mountain reveals a piece of its great evolutionary history.

That is why, since the 1950's, the TOC has been studied and researched in great detail, and undoubtedly played a significant role in the development of the theory of sea-floor spreading and the formation of new oceanic crust as we know it today.

In the area of the Geopark, a large number of geological and mining heritage elements are located such as:

- the highest peak of the Troodos Mountain range,

GEOPARKS - NTERNATIONAL GEODIVERSITY DAY

entists around the world.

eral exhibits and replicas of an ancient copper ingot, Through the "Seismology Corner," the "Kids' Room" and the "Natural Heritage Room" students can learn Troodos ophiolite complex has been created and uplifted to its present position.

Seize the opportunity to visit the geosites of the TUGGp, which are ready to share with you the story and the secrets of their great journey for a unique one in a lifetime experience.

Dr Efthymios Tsiolakis and Dr Vasilis Symeou, etsiolakis@gsd.moa.gov.cy



Mount Olympus, which consists of mantle rocks that were created several kilometres below sea level and now are exposed at an elevation of up to 1,952 m, - the largest historic asbestos mine in Europe in serpentinite, chromite deposits with mining galleries in

- dunite (an olivine rich igneous plutonic rock) outcrops of plutonic rocks which in places were intruded by younger dykes indicating the existence of multiple magma chambers during the creation of the TOC.
- outcrops of extensive parallel dyke landscapes that comprise the most irrefutable evidence of ocean seafloor spreading,
- rotated and epidotised dykes, spectacular landscapes of pillow lavas and lava flows.
- outcrops of "Cyprus-type" massive sulphide deposits with ancient and recent mining galleries as well as umbers in the pillow lavas which were created by ascending metal-rich hydrothermal fluids in the form of black smokers,
- spreading centre graben valleys and a fossilized transform fault.

These unique geological elements constitute an important and diverse Geopark with a significant contribution to a better understanding of the evolution of the oceans and our planet in general, and has established Cyprus as a geological model for geosci-

In the TUGGp Visitor Centre, located in the old renovated elementary school of the rehabilitated Asbestos Mine, visitors are informed about this unique geodiversity through a detailed tour of the museum. It includes informative panels, maguettes, touch screens, stereomicroscopes, functioning seismographs, educational interactive games, videos and animations, a documentary film, rock and mina furnace and a mine gallery from the last century. about plate tectonics, faults, earthquakes, seismometers, seismology techniques, geology and how the

the Troodos square (Geosite 6). 3. Scenic view

of the sheeted dykes at "Teisia tis Madaris" (Geosite 12). 4. An important exposure of the Lower Pillow Lavas of the Troodos Ophiolite Complex is located in a gorge of the Maroullena River

(Geosite 3).

2. Dunite body


chromite near

with banded



Dragon Ridge Great Wall

Vuntaishan UNESCO Global Geopark, China (hereafter referred to as Yuntaishan UGGp) is one of the first group of Global Geopark Network Members approved by UNESCO in 2004. It is located at the southern foot of Taihang Mountain, north of Jiaozuo City, with an area of 556 km². It is an all-inclusive Geopark which combines scientific and aesthetic values. The landscapes are defined mainly by the geology and geomorphology of the valley structure and partially by the natural ecosystem and cultural landscapes. Yuntaishan UGGp has five typical geotourism routes. These are the Yuntaishan Geotourism Route, the Qingtianhe Geotourism Route, the Shennongshan Geotourism Route, the Qinglongxia Geotourism Route and the Fenglinxia Geotourism Route. All the landscapes in these five geotourism routes include splendid views with beautiful water features and mountains that are typical for southern



water

China

Hongshixia Valley, was formed in an area subjected to a one-billion-year succession of orogenic movements and water erosion. From 2.6 million years, the zigzag shaped Hongshixia Valley was formed by river erosion along two groups of fractures in the red quartz sandstones. It is about 1.5 km long, several metres to dozens of metres wide and over 60 m deep. The rock, which owes its red colour to the oxidation of iron-bearing minerals, creates the fabulous valley with red cliffs and crystal clear

The Whale Bay is a unique landform created by a long period of river erosion in an area controlled by north-south extensional zones and subordinate east-west faults.

The Dragon Ridge Great Wall is a ridge between two gorges, with a length of 11.5 m, a height of 100-200m and width of several metres to tens of metres. It is composed of limestone, which was cut into blocks of different sizes along two sets of vertical joints. It's like a stone wall of piled up giant stones, a natural great wall.

Wang Haonan, ytsghxmb@126.com

The Whale Bay



Zhangye UGGp, China - Asia Rainbow Mountains on the Silk Road





Caigiu (Colorful Hills): Rainbow Mountains of China

Thangye Geopark is situated in Zhangye LCity, Gansu Province, China, covering an area of 1,289.71 km². Geographically, Zhangye Geopark is located on the boundary between the Qinghai-Tibet Plateau and the Inner Mongolian Plateau, the middle section of the north slope of Qilian Mountains, and the transitional zone from Qilian Mountains to Hexi Corridor. Zhangye Geopark also lies on the ancient Silk Road, a fortuitous geographic advantage which resulted in the integration of eastern and western cultures. Consequently, in addition to its rich geodiversity, Zhangye Geopark also has a special cultural heritage.

Caigiu (Colourful Hills) is one of characteristics in Zhangye Geopark. Caiqiu is composed of Early Cretaceous mudstone and silty mudstone which was deposited in a lake during the Cretaceous Period. Due to different minerals in rocks, Caigiu shows marvelously varied colors. Caigiu is also well-known as the Rainbow Mountains of China.

Binggou Danxia is another distinct feature in Zhangye Geopark. The red conglomeratic strata are preserved in this area, with various Danxia landforms, featured by the round tops, prominent ridges, steep cliffs and gentle slopes. The different stages in the development of the Danxia landforms range from the initial lane valleys and narrow ravines in initial stages of development, via rock walls, peak clusters and forests in the mature stage, to the residual peaks and pillars of the terminal stage.

The Chinese Yugur Customs Corridor is located in the centre of the Geopark. The Corridor connects the geological history and Yugur ethnic minority culture. The landscape here marks the uplift of the Qinghai-Tibet Plateau during the the Cenozoic Era. The Corridor, located in the western part of China, is a natural ecological and cultural zone integrating a geoheritage of glaciers, snow-covered peaks, primary forest, natural grassland, lakes and wetlands, waterfalls and rivers, gorges and local minority customs

liugequan (Nine Springs) was the first area in which plate tectonics was studied in China and is of international significance. Here, an ophiolite suite is associated with the existence of the early Palaeozoic Qilian Ocean, where a plate suture bears witness to the collision between the Huabei and Qaidam Plates, and the closure of the ocean and the formation of mountains during the Early Ordovician, about 490-413 million years ago. This area, with alpine vegetation and rich biodiversity is the source of many distributaries of the River Heihe.

Rong Miao, rongmiao1003@foxmail.com Zhu Pengxian, 943428316@gg.com



Residual peaks of Danxia landform in Binggou area





The Yellow River. The Yellow River is the fifth longest river in the world and the second longest river in China. It is an ideal location for geoscientific research and highly valuable for popularizing science.





Kanbula Geopark is located in the Huangnan Tibetan Autonomous Prefecture of Qinghai Province of the People's Republic of China, Its geographic coordinates are 101°38 '02 "-102 °11' 05" E. 35°00 '14 "-36 °10' 12" N. with a total area of 3,136.95 km². It is separated by approximately 1,350 km from the capital Beijing and by 100 km from Xining. The Geopark is located in the northeast margin of the Qinghai-Tibet Plateau, the south bank of the upper reaches of the Yellow River, and the eastern foot of Shenbao-Xiaqiong Snow Mountain. In terms of climate, it is characterized by a cool and semi-arid climate on a plateau, with long windy winters, short and cool summers, and distinct dry and wet seasons, with long periods of sunshine and high rates of evaporation.

Kanbula Geopark is located at the junction of three orogenic belts: West Qinling, South Qilian and East Kunlun. It belongs to the transition zone of the Zeku foreland basin of West Qinling and magmatic arc of south Qilian. The unique geographical location and complicated geological processes have created the Geopark's rich and distinctive geological heritage. Kanbula Geopark, as a comprehensive Geeopark, integrates the Maixiu ancient volcanic group, the profile of Triassic strata at Longwu River, the landslide group along the Yellow River, the ophi-

are a natural scenic site in the Chinese Yugur Customs Corridor and many visitors are attracted here to see the marvellous alpine vegetation. Three distinct planation surfaces are evident at this site.

Nine rows

of pine trees



Shenbao Snow Mountain. The altitude of the main peak is 4,612 metres above sea level. The perennial snow does not change, an unchanging silver light. According to folklore, shenbao is the ninth son of the animal Qing mountain god, Huadan, and gives the mountain its name.

Lijiaxia reservoir, a tranquil lake on a plateau. It serves the largest double-row hydropower station in the world, mainly for power generation. It also functions for irrigation and flood control. Visitors can take a boat trip to enjoy the scenery of the lake and the dam.

olite at Longwu Canyon, the Danxia landform, medium and small-sized geological structures, and scenic river landforms etc. The globally exceptional ancient volcanic group of the Maixiu region, formed in a central-fissure eruption in the Qinghai-Tibet Plateau intraplate. It is the largest and best preserved volcanic group, with numerous volcanic features in the Qinghai-Tibet Plateau which formed in the Mesozoic Era. The Triassic strata sequence at Longwu River, with a thickness of nearly ten thousand metres, records the palaeogeographic evolution of Indosinian sedimentary rocks of the central orogenic belt in the tectonic junction area of Qinling Mountains, Qilian Mountains and Kunlun Mountains. The Yellow River is the fifth longest river in the world and the second longest river in China. The uplift of the Qinghai-Tibet Plateau and the headward erosion of the Yellow River led to the formation of geological features such as landslides, Danxia landforms and terraces. It is an ideal location for geoscientific research and highly valuable for the popularization of science. In addition, The Regong Culture and Art Corridor integrates Regong art, Tibetan customs and natural scenery, making the Geopark the Tibetan cultural centre in the region of Amdo.

Suonandajie, 121145965@gg.com



UNESCO Global Geoparks

What is a UNESCO Global Geopark?

UNESCO Global Geoparks are single, unified geographical areas where sites and landscapes of international geological significance are managed with a holistic concept of protection, education and sustainable development.

A UNESCO Global Geopark uses its geological heritage, in connection with all other aspects of the area's natural and cultural heritage, to enhance awareness and understanding of key issues facing society, such as using our earth's resources sustainably, mitigating the effects of climate change and reducing natural disasters-related risks.

By raising awareness of the importance of the area's geological heritage in history and society today, UNESCO Global Geoparks give local people a sense of pride in their region and strengthen their identification with the area.

The creation of innovative local enterprises, new jobs and high quality training courses is stimulated as new sources of revenue are generated through geotourism, while the geological resources of the area are protected.

At present, there are 177 UNESCO Global Geoparks in 46 countries.

All the UNESCO Global Geoparks are institutional members of the Global Geoparks Network.

Global Geoparks Network

The Global Geoparks Network (GGN) is a non-profit and a non-governmental organisa-tion. It was initially founded in 2004 as an international partnership developed under the umbrella of UNESCO, and was officially registered as an association in 2014 subjecting to French law. The Global Geoparks Network is the official partner of UNESCO for the operation of the UNESCO Global Geoparks.

Networking and collaboration among Global Geoparks is an important component of the Global Geoparks Network.

The four GGN Regional Geoparks Networks are the Asia Pacific Geoparks Network (APGN), the European Geoparks Network (EGN), the Latin America and Caribbean Geoparks Network (GeoLAC) and the African UNESCO Global Geoparks Network (AUGGN).

www.globalgeoparksnetwork.org www.visitgeoparks.org





List of UNESCO Global Geoparks

Austria* 1. Styrian Eisenwurzen UNESCO Global Geopark 2. Ore of the Alps UNESCO Global Geopark **Belgium** 3. Famenne-Ardenne UNESCO Global Geopark Brazil 4. Araripe UNESCO Global Geopark 5. Seridó UNESCO Global Geopark 6. Southern Canyons Pathways UNESCO Global Geopark Canada 7. Stonehammer UNESCO Global Geopark 8. Tumbler Ridge UNESCO Global Geopark 9. Percé UNESCO Global Geopark 10. Cliffs of Fundy UNESCO Global Geopark 11. Discovery UNESCO Global Geopark Chile 12. Kütralkura UNESCO Global Geopark China 13. Danxiashan UNESCO Global Geopark 14. Zhangjiajie UNESCO Global Geopark 15. Yuntaishan UNESCO Global Geopark 16. Wudalianchi UNESCO Global Geopark 17. Songshan UNESCO Global Geopark 18. Shilin UNESCO Global Geopark 19. Huangshan UNESCO Global Geopark 20. Lushan UNESCO Global Geopark 21. Hexigten UNESCO Global Geopark 22. Taining UNESCO Global Geopark 23. Xingwen UNESCO Global Geopark 24. Yandangshan UNESCO Global Geopark 25. Jingpohu UNESCO Global Geopark 26. Leigiong UNESCO Global Geopark 27. Ta<mark>ishan UNESC</mark>O Global Geopark 28. Wangwushan-Daimeishan UNESCO Global Geopark 29. Fangshan UNESCO Global Geopark 30. Funiushan UNESCO Global Geopark 31. Zigong UNESCO Global Geopark 32. Longhushan UNESCO Global Geopark 33. Alxa Desert UNESCO Global Geopark 34. Qinling Zhongnanshan UNESCO Global Geopark 35. Ningde UNESCO Global Geopark 36. Leye Fengshan UNESCO Global Geopark 37. Tianzhushan UNESCO Global Geopark 38. Hong Kong UNESCO Global Geopark 39. Sangingshan UNESCO Global Geopark 40. Shennongjia UNESCO Global Geopark 41. Yanging UNESCO Global Geopark 42. Mount Kunlun UNESCO Global Geopark 43. Dali-Cangshan UNESCO Global Geopark 44. Dunhuang UNESCO Global Geopark 45. Zhijindong Cav<mark>e UNESC</mark>O Global Geopark 46. Arxan UNESC<mark>O Global G</mark>eopark 47. Keketuohai UNESCO Global Geopark 48. Guangwushan-Nuoshuihe UNESCO Global Geopark 49. Huanggang Dabieshan UNESCO Global Geopark 50. Jiuhuashan UNESCO Global Geopark 51. Yimengshan UNESCO Global Geopark 52. Xiangxi UNESCO Global Geopark 53. Zhangye UNESCO Global Geopark

Croatia

54. Papuk UNESCO Global Geopark
55. Vis Archipelago UNESCO Global Geopark
Cyprus
56. Troodos UNESCO Global Geopark
Czechia
57. Bohemian Paradise UNESCO Global Geopark
Denmark
58. Odsherred UNESCO Global Geopark
59. Vestjylland UNESCO Global Geopark
Ecuador
60. Imbabura UNESCO Global Geopark
Finland
61. Rokua UNESCO Global Geopark
62. Lauhanvuori-Hämeenkangas
UNESCO Global Geopark
63. Saimaa UNESCO Global Geopark
64. Salpausselkä UNESCO Global Geopark
France
65. Haute-Provence UNESCO Global Geopark
66. Luberon UNESCO Global Geopark
67. Massif des Bauges UNESCO Global Geopark
68. Chablais UNESCO Global Geopark
69. Monts d'Ardèche UNESCO Global Geopark
70. Causse <mark>s du Que</mark> rcy UNESCO Global Geopark
71. Beaujolais UNESCO Global Geopark
Germany*
72. Vulkaneifel UNESCO Global Geopark
73. TERRA.vita UNESCO Global Geopark
74. Bergstraße-Odenwald UNESCO Global Geopark
75. Swabian Alb UNESCO Global Geopark
76. Har <mark>z, Brau</mark> nschweiger Land UNESCO Global Geopark
77. Thuringia Inselsberg-Drei Gleichen
UNESCO Global Geopark
78. Ries UNESCO Global Geopark
Greece
79. Lesvos Island UNESCO Global Geopark
80. Psiloritis UNESCO Global Geopark
81. Chelmos Vouraikos UNESCO Global Geopark
82. Vikos - Aoos UNESCO Global Geopark
83. Sitia UNESCO Global Geopark
84. Grevena Kozani UNESCO Global Geopark
85. Kefalonia-Ithaca UNESCO Global Geopark
Hungary*
86. Bakony-Balaton UNESCO Global Geopark
Iceland
87. Katla UNESCO Global Geopark
88 <mark>. Reykjane</mark> s UNESCO Global Geopark
Indonesia
89. <mark>Batur UNESCO Gl</mark> obal Geopark
90. G <mark>unung Sewu UNES</mark> CO Global Geopark
91. Ciletuh - Palabuhanratu UNESCO Global Geopark
92. Rinjani-Lombok UNESCO Global Geopark
93. Toba Caldera UNESCO Global Geopark
94. Belitong UNESCO Global Geopark
Iran (Islamic Republic of)
95. Qeshm Island UNESCO Global Geopark
Ireland*
96. Copper Coast UNESCO Global Geopark 97. Burren & Cliffs of Moher UNESCO Global Geopark
V FURTOD & LUTTE OF MODOR LINES [] Loopark

Italy	Russ
98. Madonie UNESCO Global Geopark	141
99. Beigua UNESCO Global Geopark	Serb
100. Rocca di Cerere UNESCO Global Geopark	142
101. Adamello-Brenta UNESCO Global Geopark	Slova
102. Cilento, Vallo di Diano e Alburni	Slove
UNESCO Global Geopark	143
103. Tuscan Mining Park UNESCO Global Geopark	Spai
104. Apuan Alps UNESCO Global Geopark	144
105. Sesia Val Grande UNESCO Global Geopark	145
106. Pollino UNESCO Global Geopark	146
107. Aspromonte UNESCO Global Geopark	147
108. Maiella UNESCO Global Geopark	148
Japan	149
109. Itoigawa UNESCO Global Geopark	150
110. Unzen Volcanic Area UNESCO Global Geopark	151
111. Toya - Usu UNESCO Global Geopark	152
112. San'in Kaigan UNESCO Global Geopark	153
113. Muroto UNESCO Global Geopark	
114. Oki Islands UNESCO Global Geopark	154
115. Aso UNESCO Global Geopark	155
116. Mt. Apoi UNESCO Global Geopark 117. Izu Peninsula UNESCO Global Geopark	156
Luxembourg	157
118. Mëllerdall UNESCO Global Geopark	158
Malaysia	Swed
119. Langkawi UNESCO Global Geopark	159
Mexico	Tanz
120. Comarca Minera, Hidalgo UNESCO Global Geopark	160
121. Mixteca Alta, Oaxaca UNESCO Global Geopark	Thai
Morocco	161
122. M'Goun UNESCO Global Geopark	Turk
Netherlands	162
123. De Hondsrug UNESCO Global Geopark	Unite
Nicaragua	163
124. Rio Coco UNESCO Global Geopark	164
Norway	165
125. Gea Norvegica UNESCO Global Geopark	166
126. Magma UNESCO Global Geopark	167
127. Trollfjell UNESCO Global Geopark	168
Peru	169
128. Colca y Volcanes de Andagua	Urug
UNESCO Global Geopark	170
Poland*	Viet
129. Holy Cross Mountains UNESCO Global Geopark	171
Portugal	172
130. Naturtejo UNESCO Global Geopark	172
131. Arouca UNESCO Global Geopark	175
132. Açores UNESCO Global Geopark	* Lis
133. Terras de Cavaleiros UNESCO Global Geopark	Aust
134. Estrela UNESCO Global Geopark	174
Republic of Korea	Gern
135. Jeju Island UNESCO Global Geopark	175
136. Cheongsong UNESCO Global Geopark	175
137. Mudeungsan Area UNESCO Global Geopark	Hung
138. Hantangang UNESCO Global Geopark Romania	176
	Irela
139. Hateg Country UNESCO Global Geopark	irela

140. Buzău Land UNESCO Global Geopark





ian Federation

- . Yangan-Tau UNESCO Global Geopark
- 2. Djerdap UNESCO Global Geopark
- akia
- enia
- 8. Idrija UNESCO Global Geopark

- 4. Cabo de Gata-Níjar UNESCO Global Geopark
- 5. Sierras Subbéticas UNESCO Global Geopark
- 5. Sobrarbe-Pirineos UNESCO Global Geopark
- 7. Basque Coast UNESCO Global Geopark
- 3. Sierra Norte de Sevilla UNESCO Global Geopark
- P. Villuercas Ibores Jara UNESCO Global Geopark
-). Central Catalonia UNESCO Global Geopark
- . Molina & Alto Tajo UNESCO Global Geopark
- 2. El Hierro UNESCO Global Geopark
- 3. Lanzarote and Chinijo Islands
- UNESCO Global Geopark
- 4. Las Loras UNESCO Global Geopark
- 5. Origens UNESCO Global Geopark
- 5. Courel Mountains UNESCO Global Geopark
- . Granada UNESCO Global Geopark
- 3. Maestrazgo UNESCO Global Geopark
- P. Platåbergen UNESCO Global Geopark
-). Ngorongoro Lengai UNESCO Global Geopark
- . Satun UNESCO Global Geopark

- 2. Kula Salihli UNESCO Global Geopark
- ed Kingdom of Great Britain and Northern Ireland*
- 3. North Pennines AONB UNESCO Global Geopark
- 4. North-West Highlands UNESCO Global Geopark
- 5. Fforest Fawr UNESCO Global Geopark
- 5. English Riviera UNESCO Global Geopark
- 7. GeoMôn UNESCO Global Geopark
- 3. Shetland UNESCO Global Geopark
- P. Black Country UNESCO Global Geopark iuav
-). Grutas del Palacio UNESCO Global Geopark Nam
- . Dong Van Karst Plateau UNESCO Global Geopark
- Non nuoc Cao Bang UNESCO Global Geopark
- B. Dak Nong UNESCO Global Geopark

t of transnational UNESCO Global Geoparks. ria & Slovenia

- 4. Karawanken / Karavanke UNESCO Global Geopark nanv & Poland
- 5. Muskauer Faltenbogen / Łuk Mużakowa
- UNESCO Global Geopark
- gary & Slovakia
- 5. Novohrad-Nógrád UNESCO Global Geopark
- nd & United Kingdom of Great Britain and Northern Ireland
- 177. Cuilacagh Lakelands UNESCO Global Geopark







How Geoparks can contribute to the International Geodiversity Day? Watch the video and find exceptional examples of the UNESCO Global Geoparks' rich geodiversity

https://globalgeoparksnetwork.org/?page_id=2934





